


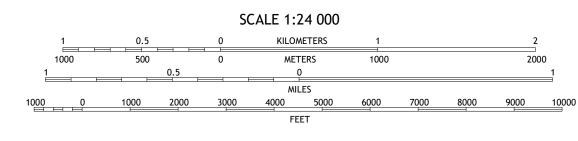
..FWS National Wetlands Inventory Not Available

Produced by the United States Geological Survey



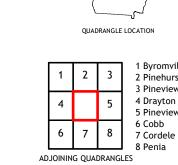
Grid Zone Designat

17S 17R 32°N



CONTOUR INTERVAL 10 FEET NORTH AMERICAN VERTICAL DATUM OF 1988

This map was produced to conform with the National Geospatial Program US Topo Product Standard, 2011. A metadata file associated with this product is draft version 0.6.18



GEORGIA

ROAD CLASSIFICATION

US Route

Secondary Hwy -

Interstate Route

Ramp

Local Road

4WD