

**Produced by the United States Geological Survey** North American Datum of 1983 (NAD83) World Geodetic System of 1984 (WGS84). Projection and 1 000-meter grid: Universal Transverse Mercator, Zone 17S 10 000-foot ticks: Georgia Coordinate System of 1983 (east zone) zone)

<u>6° 13′</u> 110 MILS G

UTM GRID AND 2017 MAGNETIC NORTH DECLINATION AT CENTER OF SHEET

U.S. National Grid 100,000-m Square ID

LT

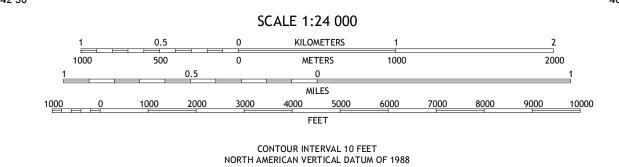
Grid Zone Designation 17S

0° 56′ 17 MILS

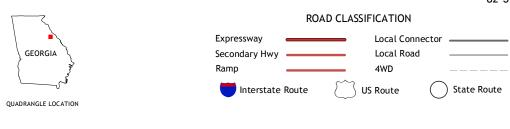
This map is not a legal document. Boundaries may be generalized for this map scale. Private lands within government reservations may not be shown. Obtain permission before entering private lands.

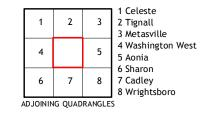
Imagery	NAIP, December 2	2015
Roads	U.S. Census Bureau, 2015 - 2	2016
Names	GNIS,	2016
Hydrography	National Hydrography Dataset,	2015
Contours	National Elevation Dataset,	2008
Boundaries	Multiple sources; see metadata file 1972 - 1	2016

Wetlands......FWS National Wetlands Inventory 1977 - 2014



This map was produced to conform with the National Geospatial Program US Topo Product Standard, 2011. A metadata file associated with this product is draft version 0.6.19





GEORGIA

WASHINGTON EAST, GA 2017

NSN. 7643016362158