
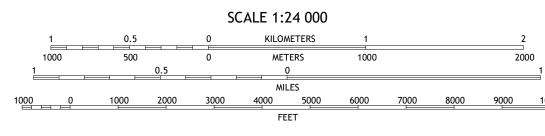


...NAIP, October 2017 - December 2017 Hydrography..... Boundaries... ..FWS National Wetlands Inventory Not Available Wetlands...



LQ

Grid Zone Designati 17R



CONTOUR INTERVAL 5 FEET
NORTH AMERICAN VERTICAL DATUM OF 1988 This map was produced to conform with the National Geospatial Program US Topo Product Standard, 2011. A metadata file associated with this product is draft version 0.6.18

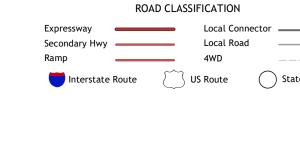


ADJOINING QUADRANGLES

4 Waycross West 5 Hoboken West

6 Waycross SW

7 Waycross SE 8 Fort Mudge



State Route