

82°37'30"

6° 17 / 112 MILS G

UTM GRID AND 2017 MAGNETIC NORTH DECLINATION AT CENTER OF SHEET

U.S. National Grid

100,000-m Square ID

LT

Grid Zone Designation 17S

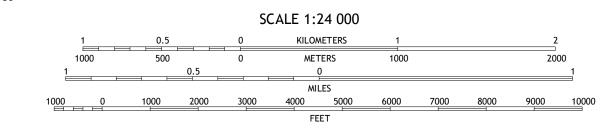
0° 52′ 15 MILS

Produced by the United States Geological Survey North American Datum of 1983 (NAD83) World Geodetic System of 1984 (WGS84). Projection and 1 000-meter grid: Universal Transverse Mercator, Zone 17S 10 000-foot ticks: Georgia Coordinate System of 1983 (east zone)

This map is not a legal document. Boundaries may be generalized for this map scale. Private lands within government reservations may not be shown. Obtain permission before entering private lands.

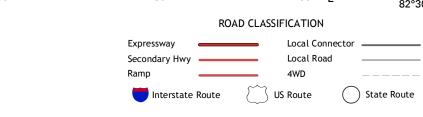
Imagery	NAIP, December 20	015
Roads	U.S. Census Bureau, 2015 - 20	016
Names	GNIS, 20	016
Hydrography	National Hydrography Dataset, 20	015
Contours	National Elevation Dataset, 20	300
Boundaries	.Multiple sources; see metadata file 1972 - 20	016

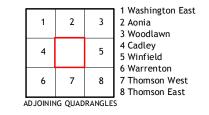
Wetlands......FWS National Wetlands Inventory 1977 - 2014



CONTOUR INTERVAL 10 FEET NORTH AMERICAN VERTICAL DATUM OF 1988

This map was produced to conform with the National Geospatial Program US Topo Product Standard, 2011. A metadata file associated with this product is draft version 0.6.19





GEORGIA

QUADRANGLE LOCATION

WRIGHTSBORO, GA 2017

