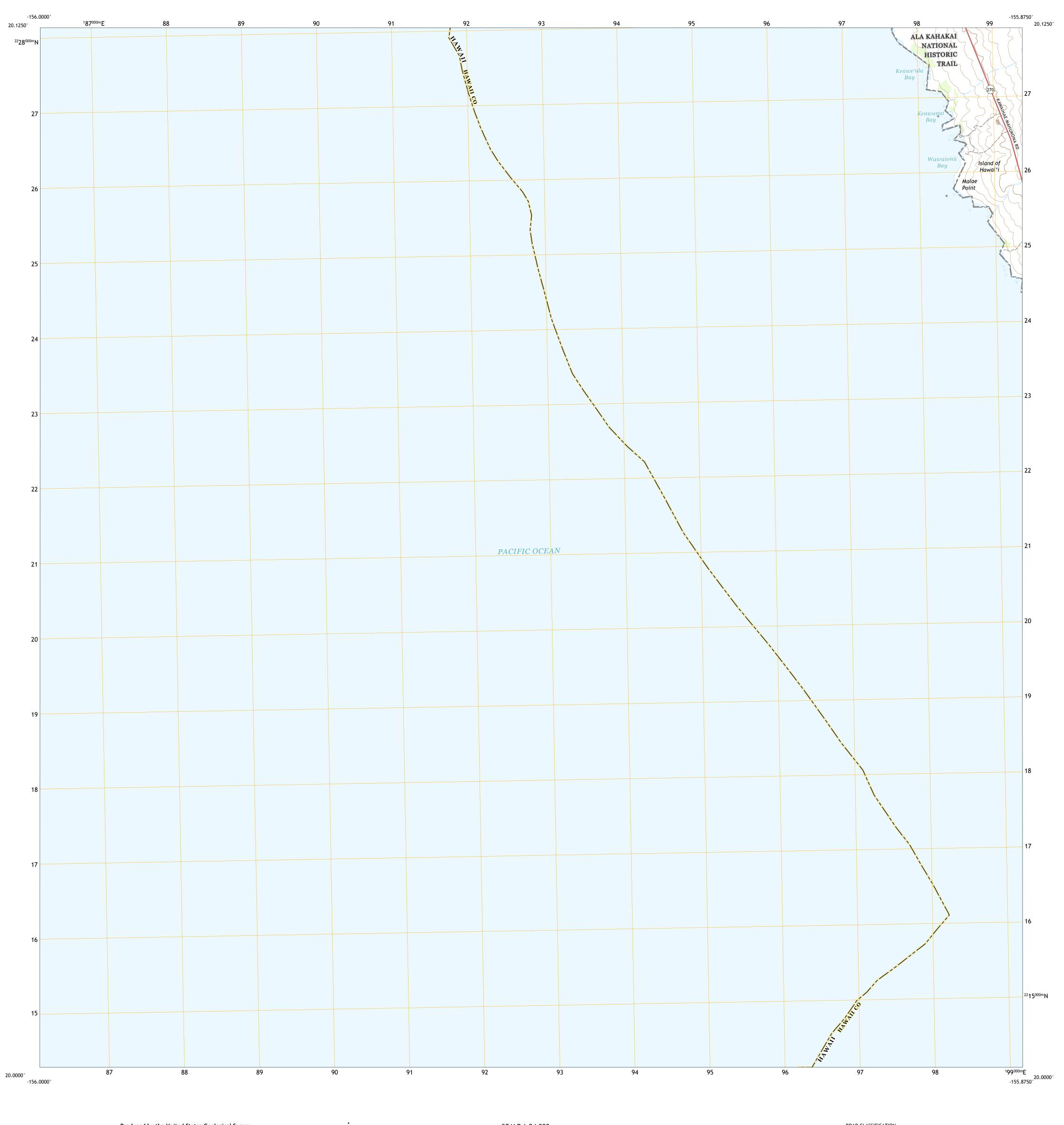

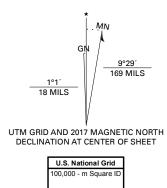
U.S. DEPARTMENT OF THE INTERIOR U.S. GEOLOGICAL SURVEY



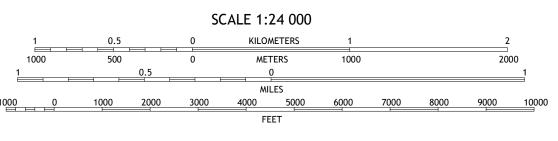






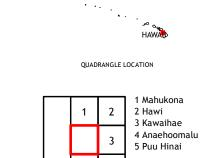
JC

Grid Zone Designatio 5Q



CONTOUR INTERVAL 40 FEET DATUM IS LOCAL MEAN SEA LEVEL

This map was produced to conform with the National Geospatial Program US Topo Product Standard, 2011. A metadata file associated with this product is draft version 0.6.18



ADJOINING QUADRANGLES



