


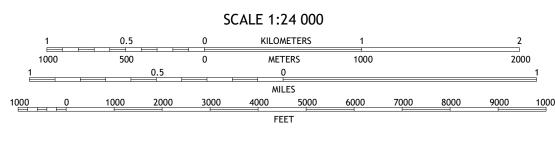
This map is not a legal document. Boundaries may be

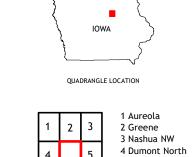
generalized for this map scale. Private lands within government reservations may not be shown. Obtain permission before



WH

Grid Zone Designation





ADJOINING QUADRANGLES

5 Clarksville

8 Coster

6 Dumont South 7 Butler Center

