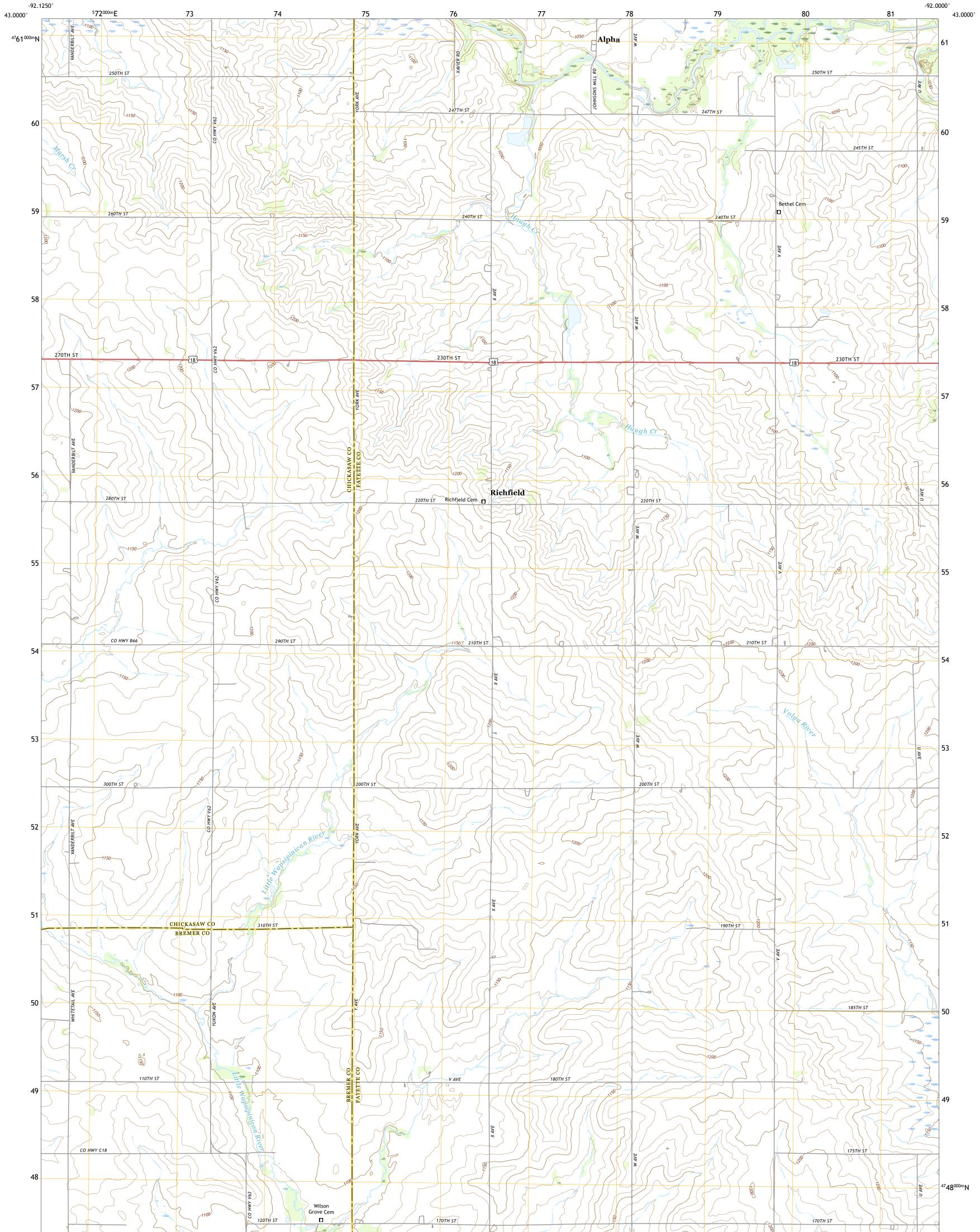


U.S. DEPARTMENT OF THE INTERIOR U.S. GEOLOGICAL SURVEY



ALPHA QUADRANGLE IOWA 7.5-MINUTE SERIES

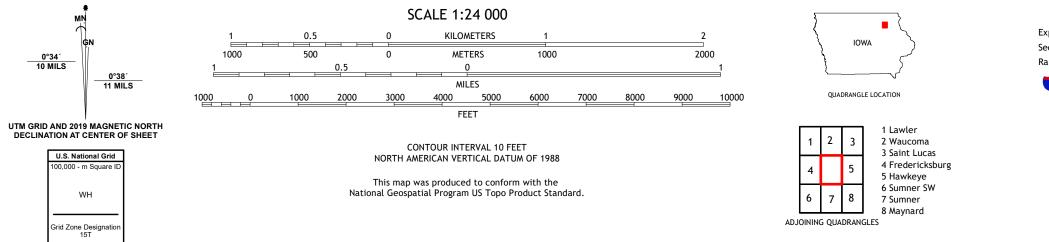





Produced by the United States Geological Survey North American Datum of 1983 (NAD83) World Geodetic System of 1984 (WGS84). Projection and 1 000-meter grid:Universal Transverse Mercator, Zone 15T This map is not a legal document. Boundaries may be generalized for this map scale. Private lands within government reservations may not be shown. Obtain permission before entering private lands.

Imagery......NAIP, August 2017 - October 2017 Roads.......GNIS, 1979 - 2019 Names......GNIS, 1979 - 2019 Hydrography......GNIS, 1979 - 2019 Hydrography......National Hydrography Dataset, 2004 - 2018 Contours.....National Elevation Dataset, 2012 Boundaries.....Multiple sources; see metadata file 2019 - 2021 Public Land Survey System......BLM, 2020 Wetlands......BLM, 2020

0°34′ 10 MILS





ALPHA, IA

2022

