


Produced by the United States Geological Survey

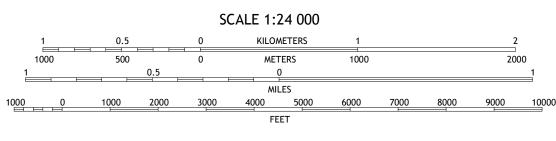
North American Datum of 1983 (NAD83) World Geodetic System of 1984 (WGS84). Projection and 1 000-meter grid:Universal Transverse Mercator, Zone 15T

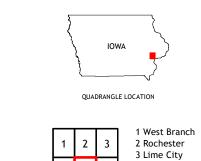


XG

XF

Grid Zone Designation 15T





ADJOINING QUADRANGLES

4 West Liberty 5 Wilton

6 Nichols 7 Muscatine NW

8 Muscatine

