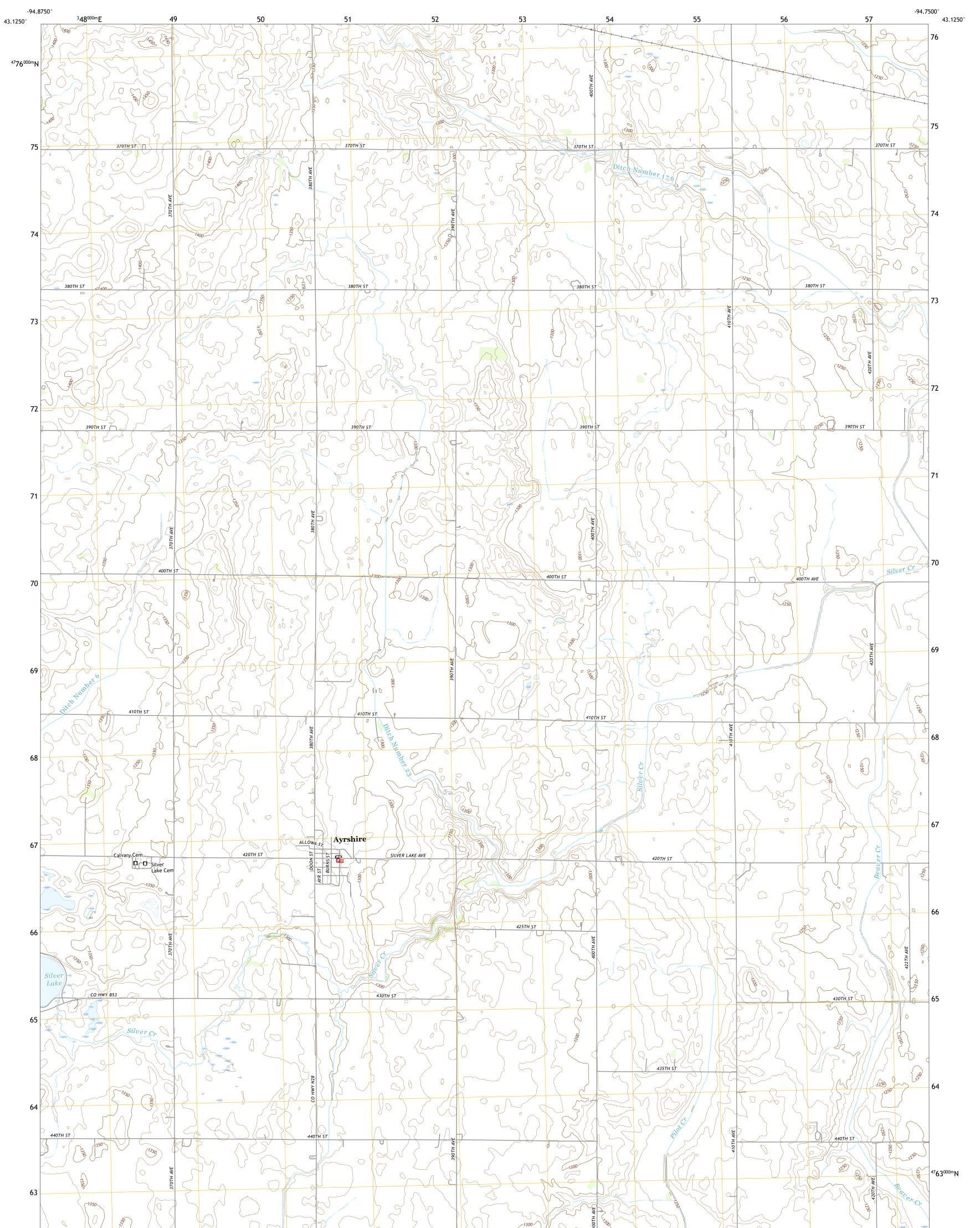


U.S. DEPARTMENT OF THE INTERIOR U.S. GEOLOGICAL SURVEY



AYRSHIRE QUADRANGLE IOWA - PALO ALTO COUNTY 7.5-MINUTE SERIES





Produced by the United States Geological Survey North American Datum of 1983 (NAD83) World Geodetic System of 1984 (WGS84). Projection and 1 000-meter grid:Universal Transverse Mercator, Zone 15T This map is not a legal document. Boundaries may be generalized for this map scale. Private lands within government reservations may not be shown. Obtain permission before entering private lands.

Imagery..... Roads..... Names.....NAIP, July 2017 - October 2017 U.S. Census Bureau, 2015GNIS, 2008 - 2021

 National Hydrography
 Dataset, 2004 - 2018

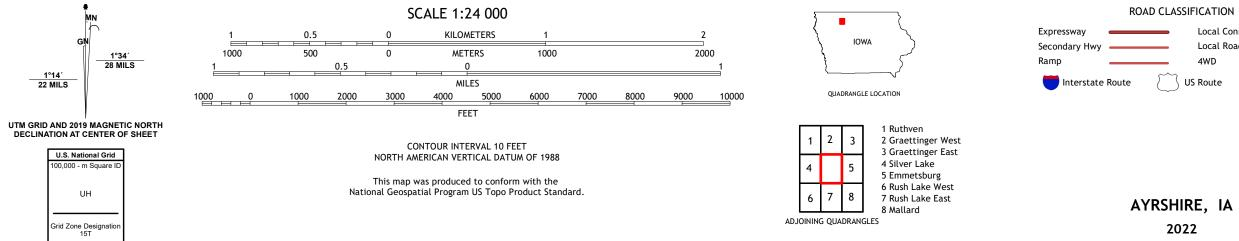
 Contours
 National Elevation Dataset, 2005

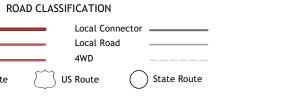
 Boundaries
 Multiple sources; see metadata file 2016 - 2021

 Public
 Land Survey System

 Buttands
 BLM, 2020

 Wetlands
 Inventory Not Available





2022

