
7.5-MINUTE SERIES



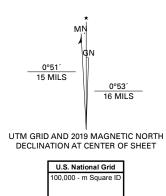






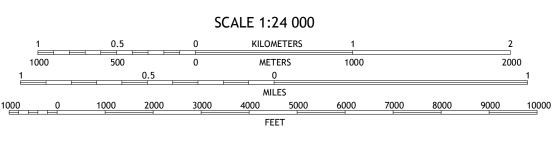
National

Wetlands



XG

Grid Zone Designati 15T



CONTOUR INTERVAL 10 FEET

NORTH AMERICAN VERTICAL DATUM OF 1988

This map was produced to conform with the National Geospatial Program US Topo Product Standard, 2011.

A metadata file associated with this product is draft version 0.6.18





