


National

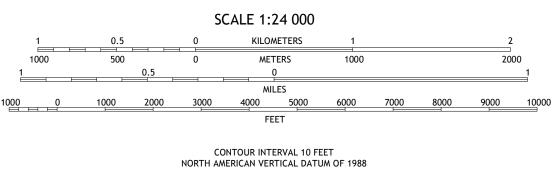
Wetlands.....

Wetlands



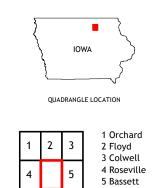
WH

Grid Zone Designation



This map was produced to conform with the National Geospatial Program US Topo Product Standard, 2011.

A metadata file associated with this product is draft version 0.6.18



ADJOINING QUADRANGLES

6 Greene

8 Nashua

7 Nashua NW

