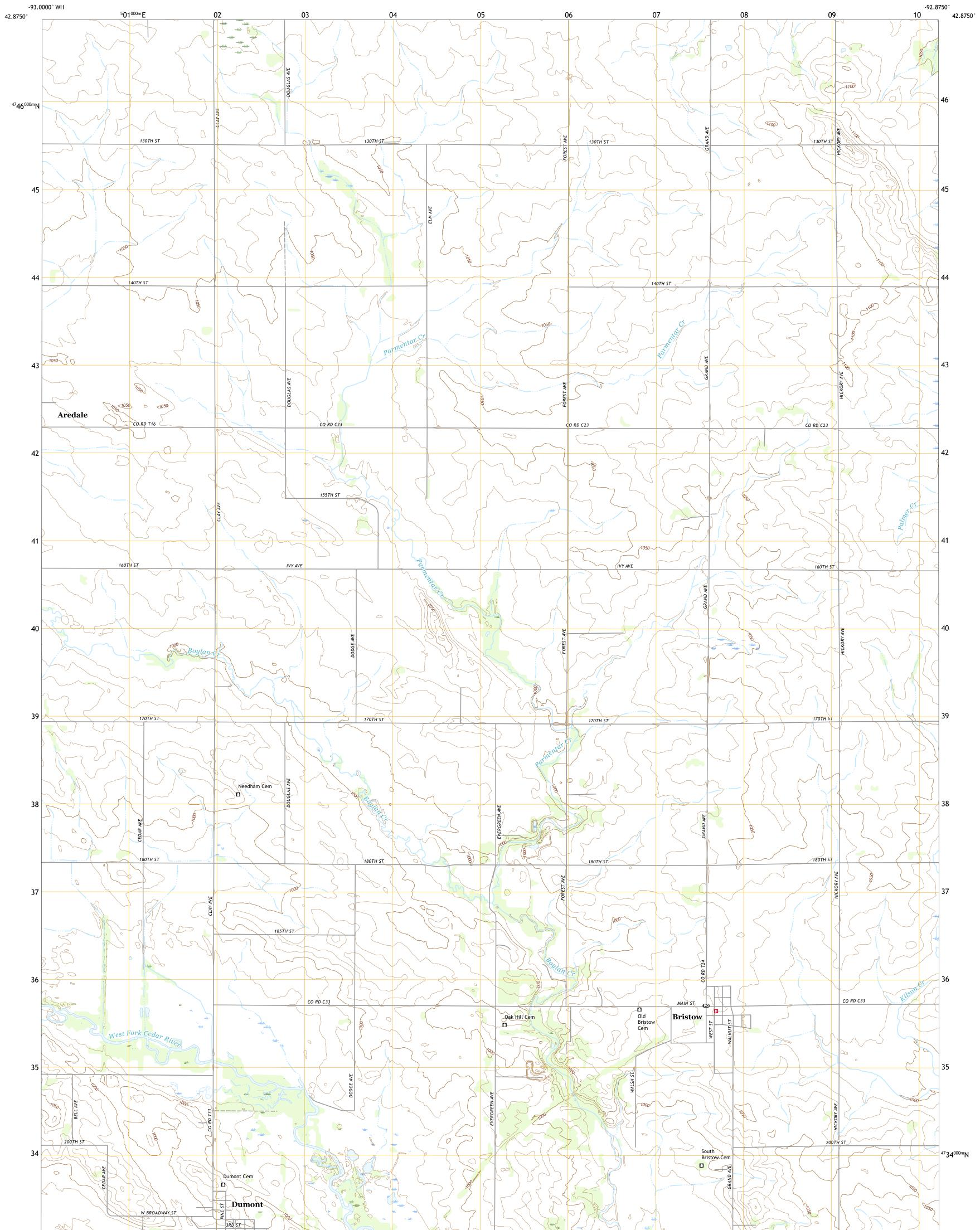
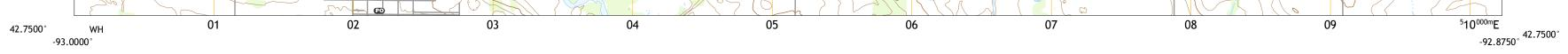




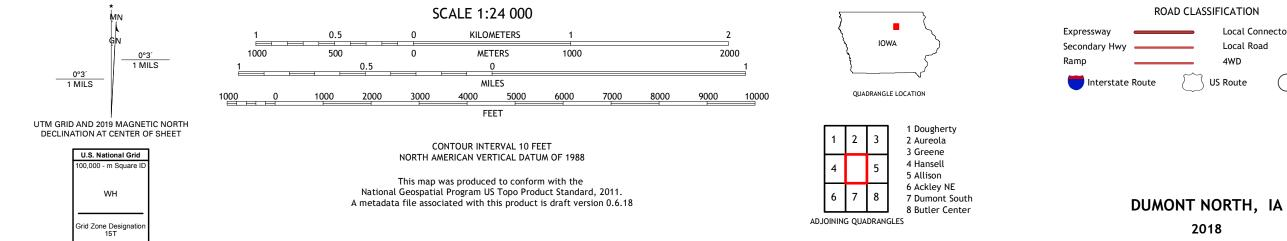
DUMONT NORTH QUADRANGLE IOWA - BUTLER COUNTY 7.5-MINUTE SERIES





Produced by the United States Geological Survey North American Datum of 1983 (NAD83) World Geodetic System of 1984 (WGS84). Projection and 1 000-meter grid:Universal Transverse Mercator, Zone 15T This map is not a legal document. Boundaries may be generalized for this map scale. Private lands within government reservations may not be shown. Obtain permission before entering private lands.

Imagery.... Roads..... Names.....NAIP, September 2017 - October 2017 U.S. Census Bureau, 2018GNIS, 1979 - 2018



ROAD CLASSIFICATION Local Connector _____ Local Road 4WD US Route State Route

