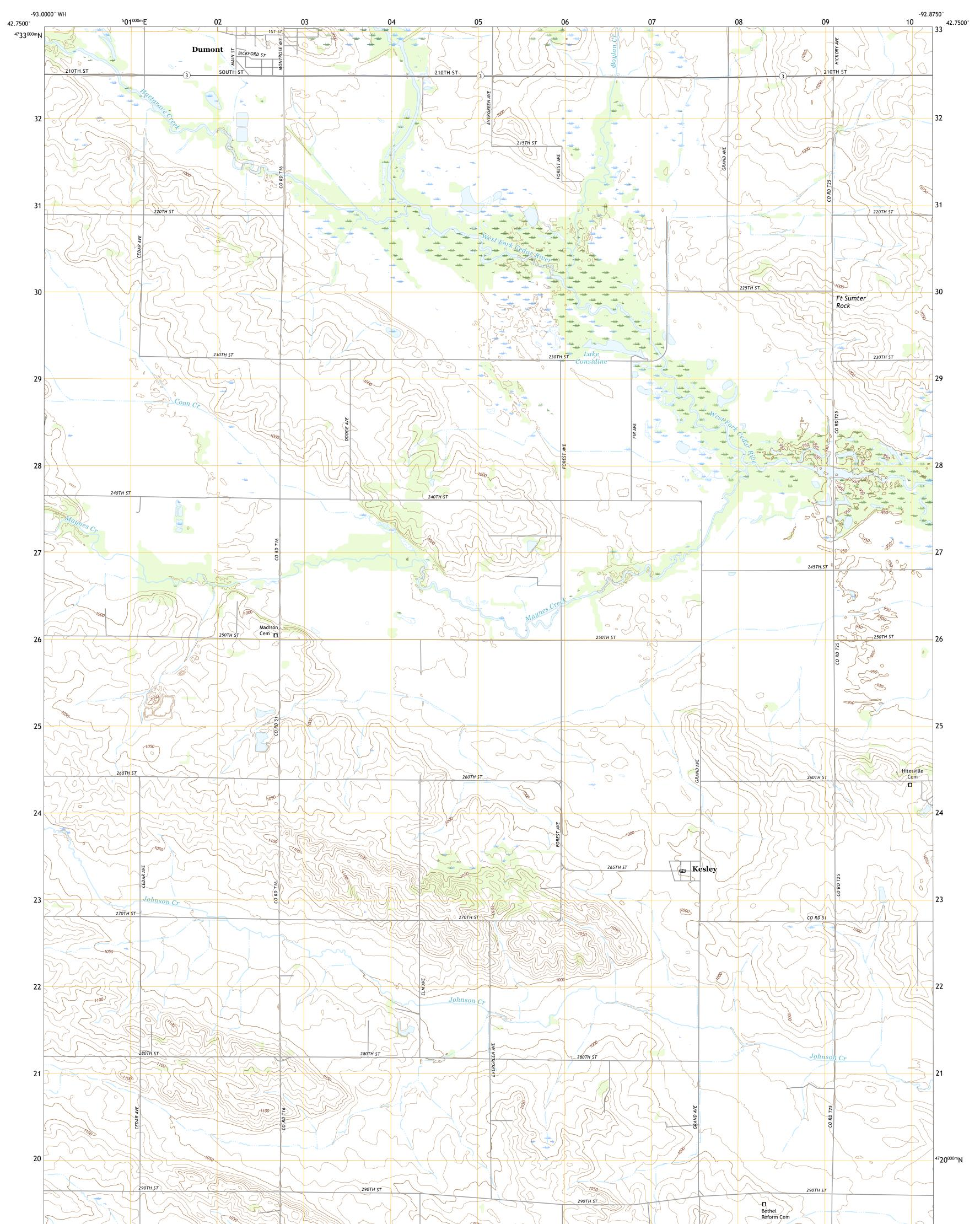
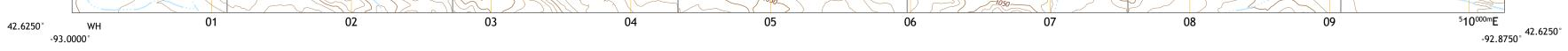


U.S. DEPARTMENT OF THE INTERIOR U.S. GEOLOGICAL SURVEY



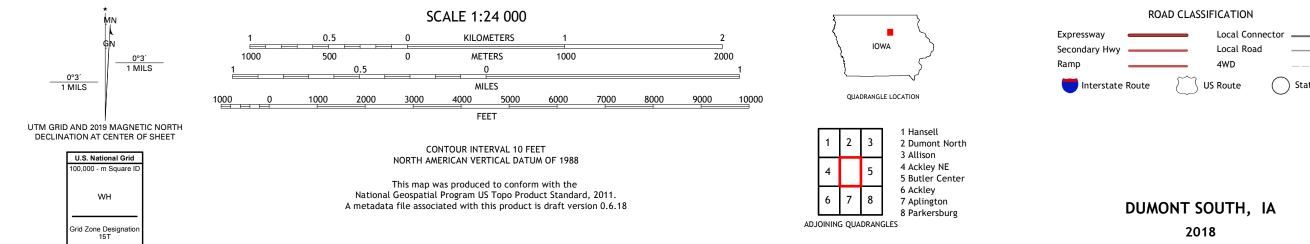
DUMONT SOUTH QUADRANGLE IOWA - BUTLER COUNTY 7.5-MINUTE SERIES





Produced by the United States Geological Survey North American Datum of 1983 (NAD83) World Geodetic System of 1984 (WGS84). Projection and 1 000-meter grid:Universal Transverse Mercator, Zone 15T This map is not a legal document. Boundaries may be generalized for this map scale. Private lands within government reservations may not be shown. Obtain permission before entering private lands.

Imagery.... Roads..... Names.....NAIP, September 2017 - October 2017 U.S. Census Bureau, 2018GNIS, 1979 - 2016 Names.....Nation Hydrography.....Nation Contours..... Boundaries......Multiple sources; Public Land Survey System...... Wetlands......FWS Natior National Hydrography Dataset, 2006 - 2018 National Elevation Dataset, 2012 Multiple sources; see metadata file 2016 - 2017 Survey System......BLM, 2017 National Wetlands Inventory 2002





State Route