


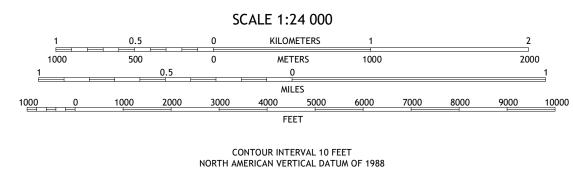
-94.0000°



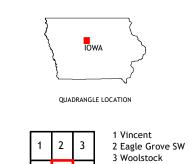
VH

VG

Grid Zone Designation



This map was produced to conform with the National Geospatial Program US Topo Product Standard.



ADJOINING QUADRANGLES

4 Evanston 5 Webster City

6 Lehigh 7 Stratford

8 Stanhope

