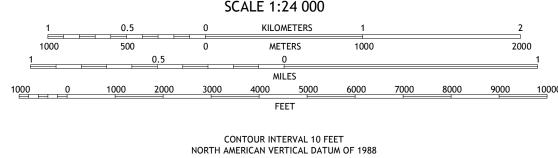


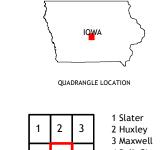
VG

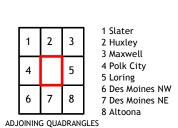
Grid Zone Designation



This map was produced to conform with the National Geospatial Program US Topo Product Standard, 2011.

A metadata file associated with this product is draft version 0.6.18





4WD

Secondary Hwy -

Interstate Route

Ramp