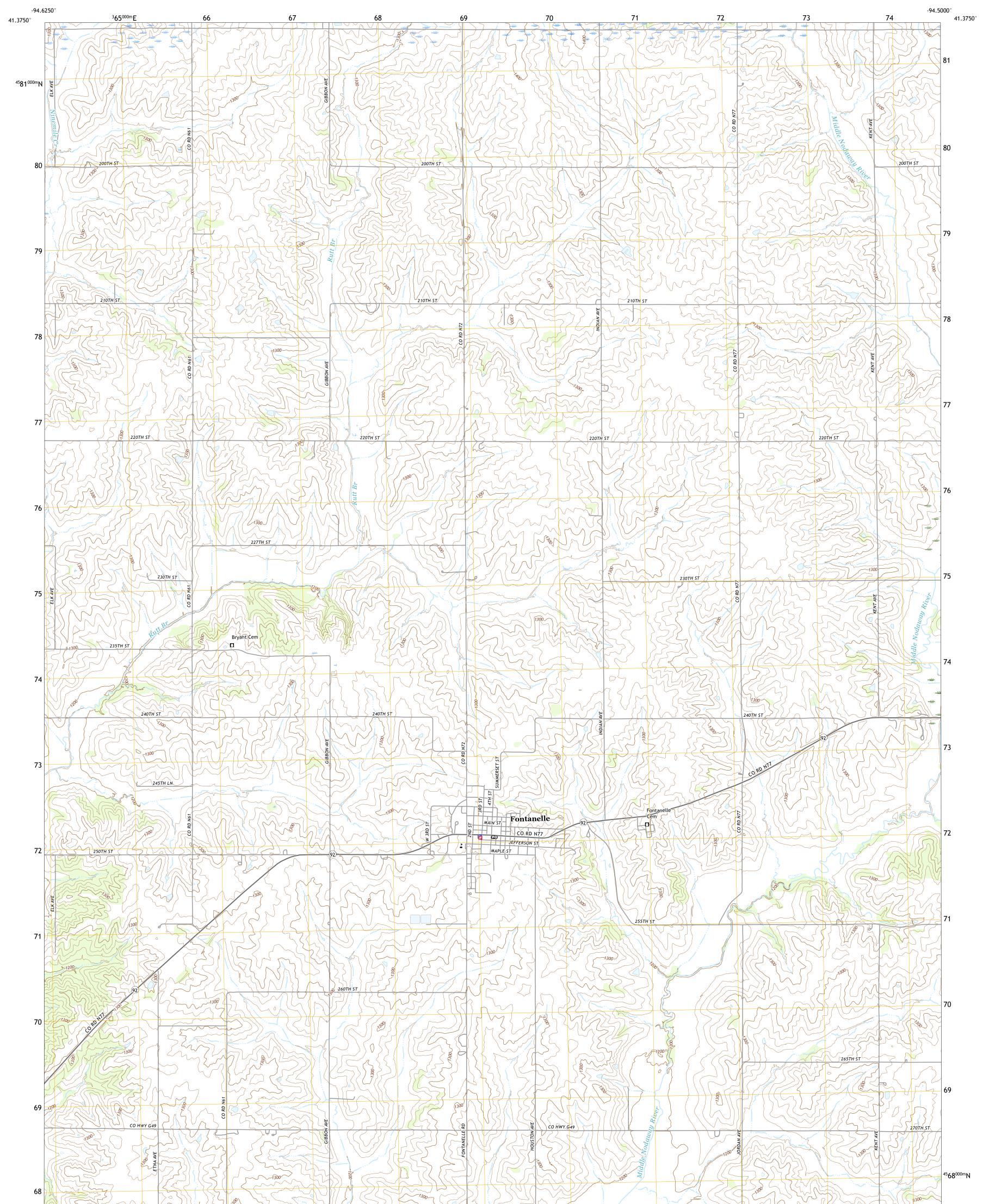
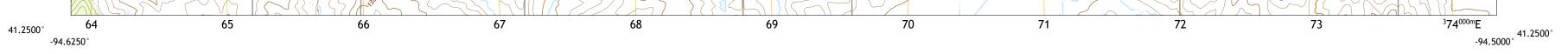


U.S. DEPARTMENT OF THE INTERIOR U.S. GEOLOGICAL SURVEY



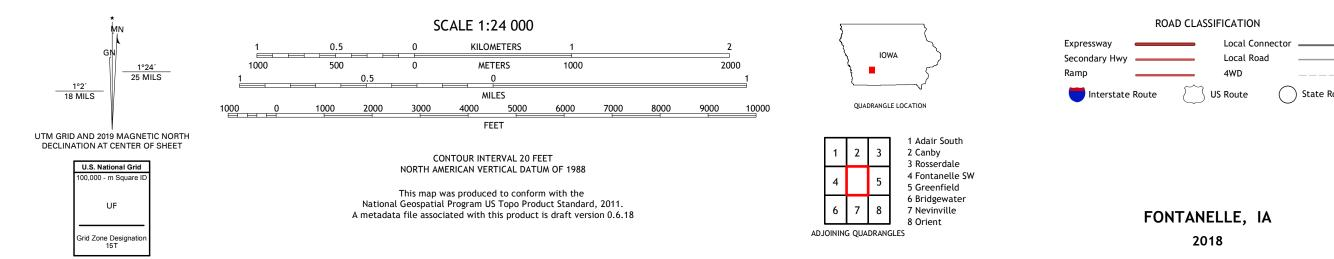
FONTANELLE QUADRANGLE IOWA - ADAIR COUNTY 7.5-MINUTE SERIES





Produced by the United States Geological Survey North American Datum of 1983 (NAD83) World Geodetic System of 1984 (WGS84). Projection and 1 000-meter grid:Universal Transverse Mercator, Zone 15T This map is not a legal document. Boundaries may be generalized for this map scale. Private lands within government reservations may not be shown. Obtain permission before entering private lands.

Imagery..... Roads...... Names.....NAIP, July 2017 - October 2017U.S. Census Bureau, Not AvailableGNIS, 1979 - 2018



NSN. 7 6 4 3 0 1 6 3 6 2 7 0 7 NGA REF NO. US GS X 2 4 K 1 5 7 1 6

State Route