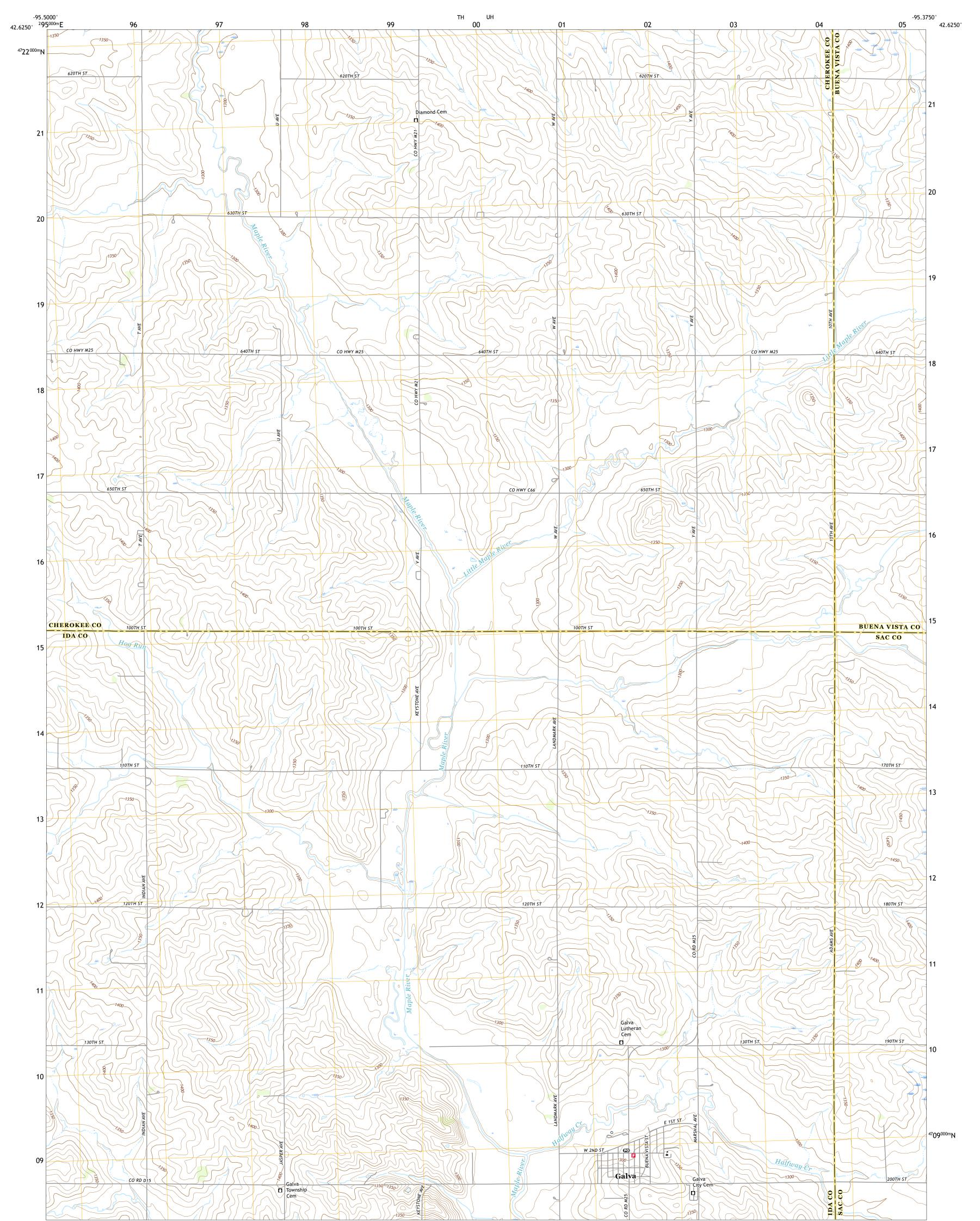


The National Map US Topo

GALVA QUADRANGLE 7.5-MINUTE SERIES





Produced by the United States Geological Survey North American Datum of 1983 (NAD83) World Geodetic System of 1984 (WGS84). Projection and 1 000-meter grid:Universal Transverse Mercator, Zone 15T This map is not a legal document. Boundaries may be generalized for this map scale. Private lands within government reservations may not be shown. Obtain permission before entering private lands.

Imagery.... Roads..... Names.....NAIP, July 2017 - October 2017 U.S. Census Bureau, 2018GNIS, 1979 - 2018

 Names......GNN, 1979 - 2018


 Hydrography.....National Hydrography Dataset, 2006 - 2018


 Contours.....National Elevation Dataset, 1999

 Boundaries.....Multiple sources; see metadata file 2016 - 2017

 Public Land Survey System......BLM, 2017

 Wetlands.....FWS National Wetlands Inventory 2002





NSN. 7643016362722 NGA REF NO. US GS X 24 K 16730