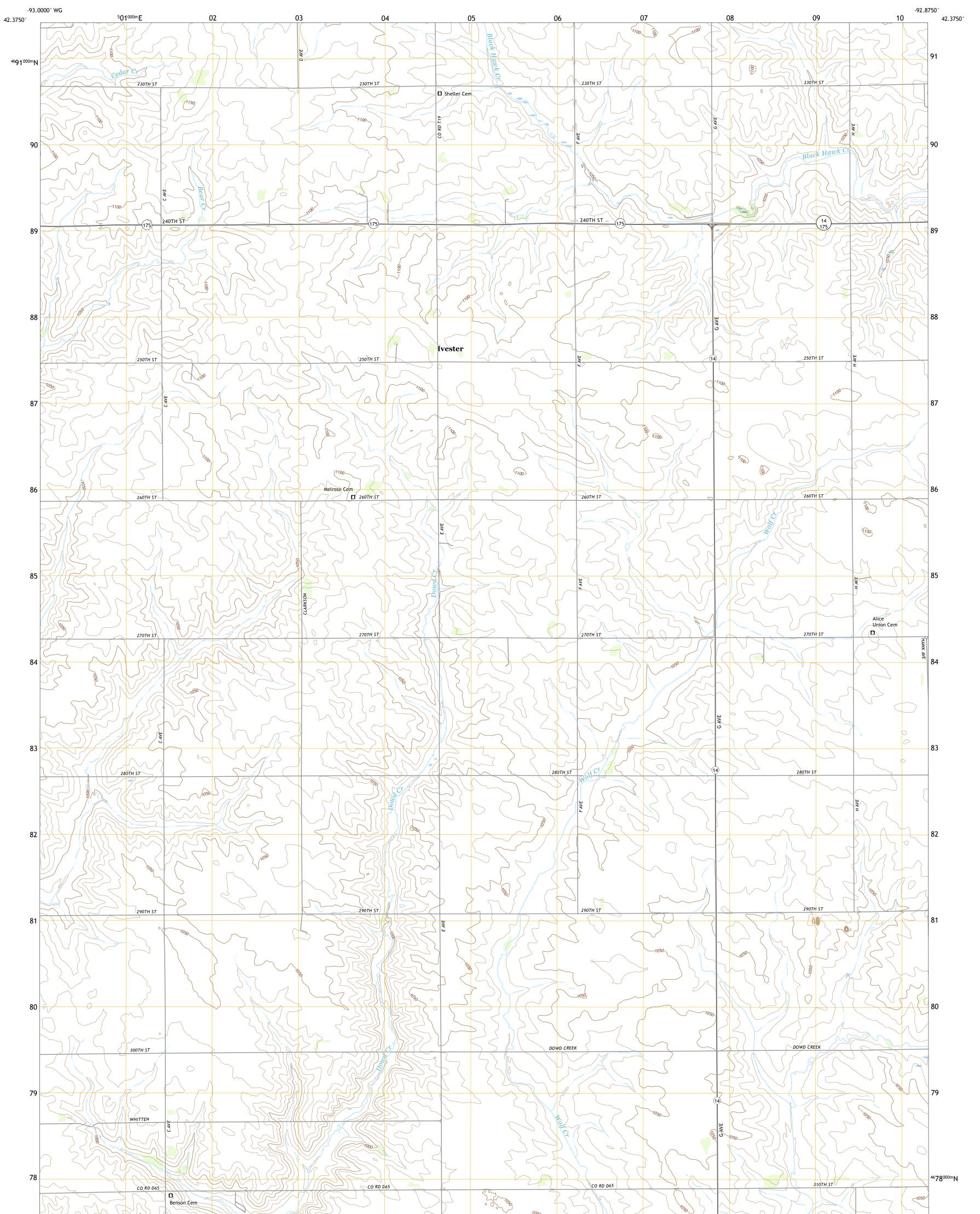



U.S. DEPARTMENT OF THE INTERIOR U.S. GEOLOGICAL SURVEY



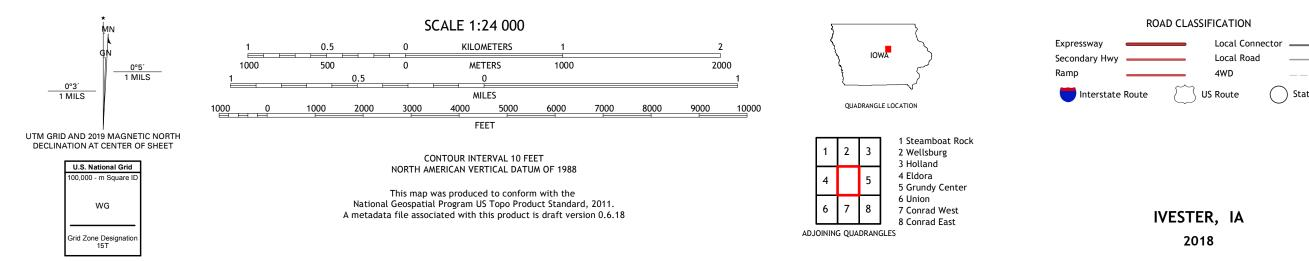
IVESTER QUADRANGLE IOWA - GRUNDY COUNTY 7.5-MINUTE SERIES





Produced by the United States Geological Survey North American Datum of 1983 (NAD83) World Geodetic System of 1984 (WGS84). Projection and 1 000-meter grid:Universal Transverse Mercator, Zone 15T This map is not a legal document. Boundaries may be generalized for this map scale. Private lands within government reservations may not be shown. Obtain permission before entering private lands.

Imagery......NAIP, September 2017 - October 2017Roads......U.S.CensusNames.......GNIS, 1979 - 2016Hydrography.....NationalHydrography Dataset, 2006 - 2018Contours.....NationalElevationBoundaries.....Multiplesources; seeMetlands......BLM, 2017Wetlands.....FWSNationalWetlandsInventory2002



State Route