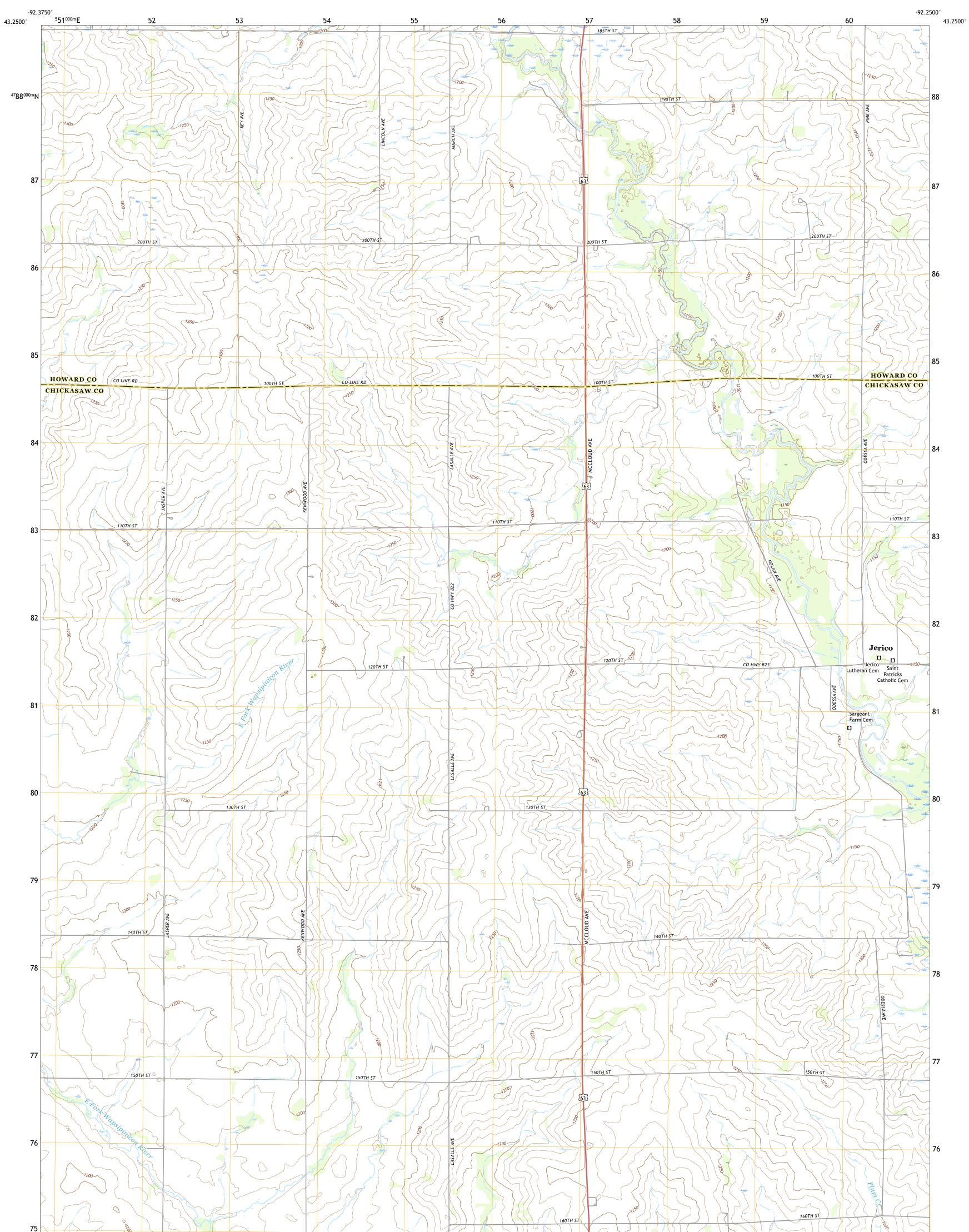
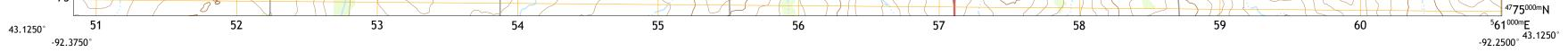


## U.S. DEPARTMENT OF THE INTERIOR U.S. GEOLOGICAL SURVEY



JERICO QUADRANGLE IOWA 7.5-MINUTE SERIES





Produced by the United States Geological Survey North American Datum of 1983 (NAD83) World Geodetic System of 1984 (WGS84). Projection and 1 000-meter grid:Universal Transverse Mercator, Zone 15T This map is not a legal document. Boundaries may be generalized for this map scale. Private lands within government reservations may not be shown. Obtain permission before entering private lands.

Imagery.... Roads..... Names..... ......NAIP, August 2017 - October 2017 U.S. Census Bureau, 2018 .....GNIS, 2000 - 2016 

 Names......GNN, 2000 - 2016

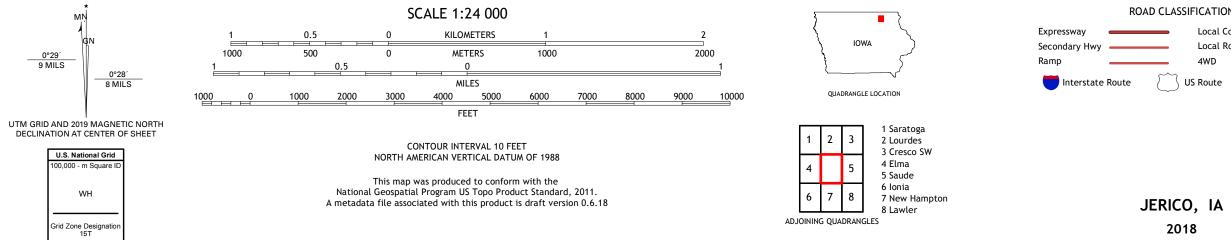
 Hydrography.....National Hydrography Dataset, 2004 - 2018

 Contours.....National Elevation Dataset, 2005

 Boundaries.....Multiple sources; see metadata file 2016 - 2017

 Public Land Survey System......BLM, 2017

 Wetlands......FWS National Wetlands Inventory 2002



ROAD CLASSIFICATION Local Connector Local Road \_\_\_\_\_ 4WD \_\_\_\_\_ US Route State Route

2018

