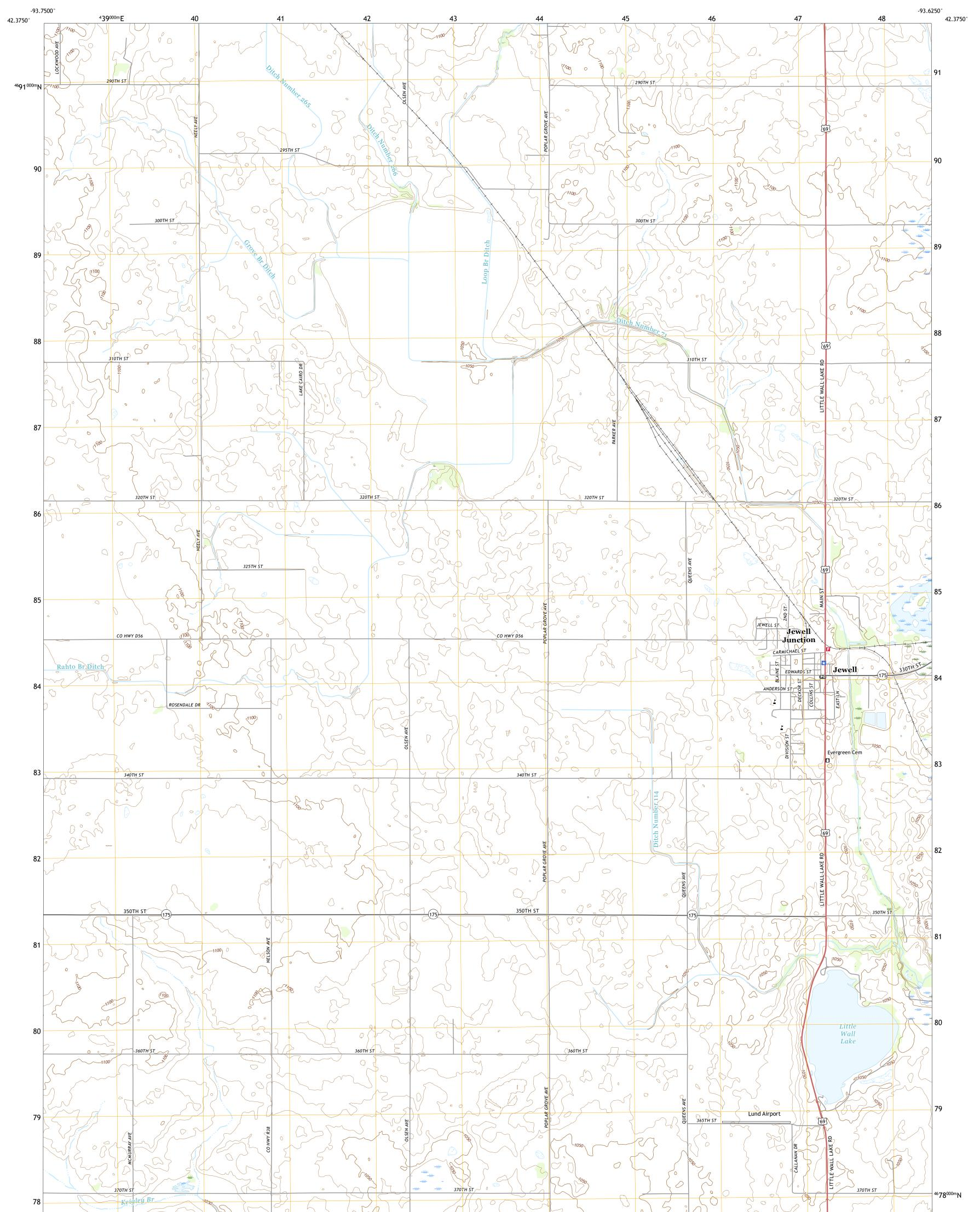


## U.S. DEPARTMENT OF THE INTERIOR U.S. GEOLOGICAL SURVEY



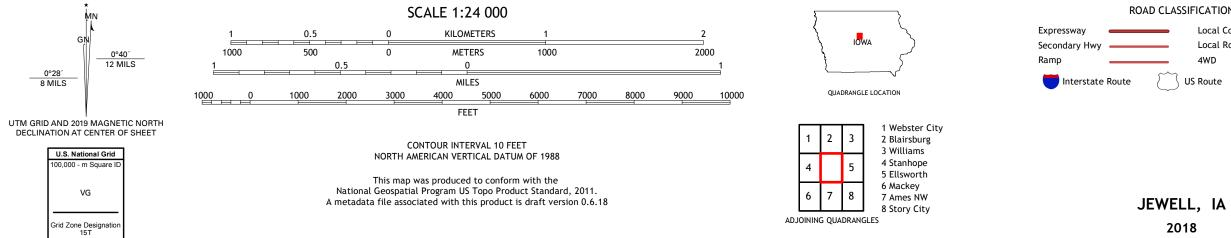


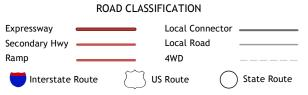




Produced by the United States Geological Survey North American Datum of 1983 (NAD83) World Geodetic System of 1984 (WGS84). Projection and 1 000-meter grid:Universal Transverse Mercator, Zone 15T This map is not a legal document. Boundaries may be generalized for this map scale. Private lands within government reservations may not be shown. Obtain permission before entering private lands.

Imagery.... Roads..... Names..... ......NAIP, August 2017 - October 2017 U.S. Census Bureau, 2018 .....GNIS, 1979 - 2018 GNIS, 1979 - 2018 Hydrography......National Hydrography Dataset, 2005 - 2018 Contours......National Elevation Dataset, 2012 Boundaries......Multiple sources; see metadata file 2016 - 2017 Public Land Survey System......BLM, 2017 Wetlands.....BLM, 2017 Wetlands Inventorv 2002





2018

