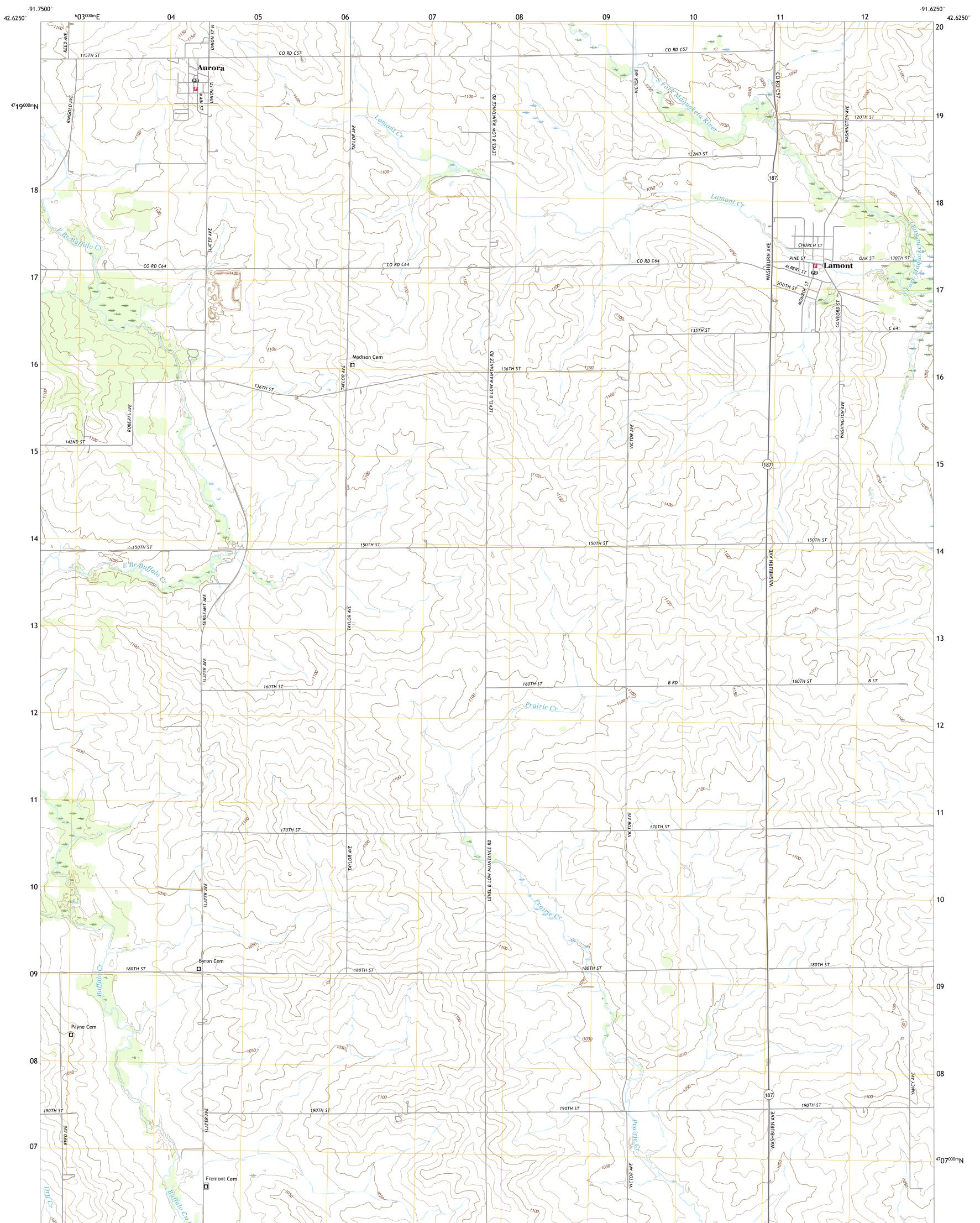
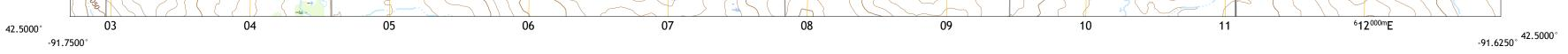


U.S. DEPARTMENT OF THE INTERIOR U.S. GEOLOGICAL SURVEY



LAMONT QUADRANGLE IOWA - BUCHANAN COUNTY 7.5-MINUTE SERIES





Produced by the United States Geological Survey North American Datum of 1983 (NAD83) World Geodetic System of 1984 (WGS84). Projection and 1 000-meter grid:Universal Transverse Mercator, Zone 15T This map is not a legal document. Boundaries may be generalized for this map scale. Private lands within government reservations may not be shown. Obtain permission before entering private lands.

 Imagery......NAIP, August 2017 - October 2017

 Roads......U.S.
 Census
 Bureau,
 2018


 Names......GNIS, 1979 - 2018

 Hydrography.....National Hydrography Dataset,
 2004 - 2018

 Contours.....National Elevation Dataset,
 2005

 Boundaries.....Multiple sources;
 see metadata
 file
 2016 - 2017

 Public Land Survey System......FWS National Wetlands
 Inventory
 2002



 ROAD CLASSIFICATION

 Local Connector

 Local Road

 4WD

 US Route

 State Route