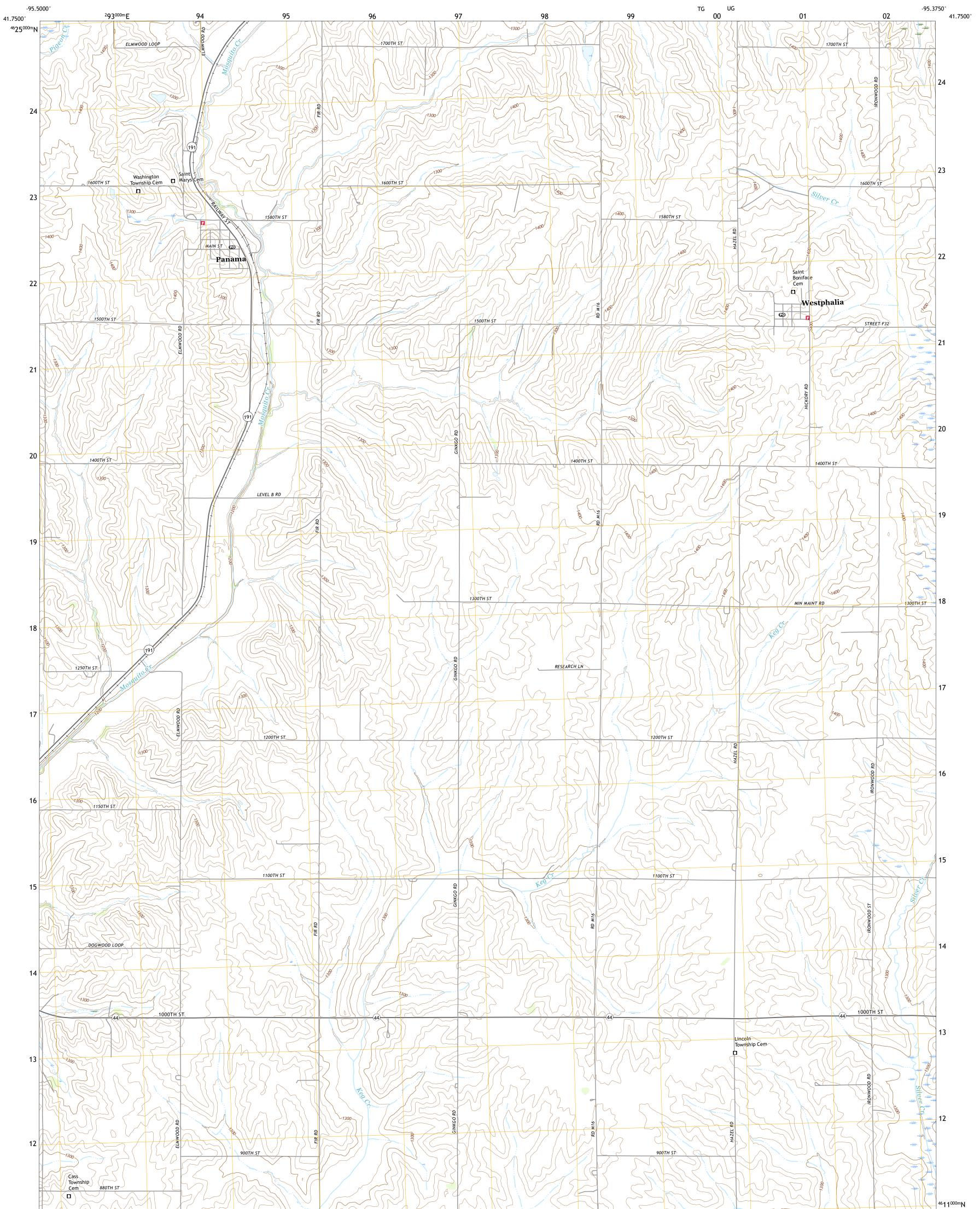



U.S. DEPARTMENT OF THE INTERIOR U.S. GEOLOGICAL SURVEY



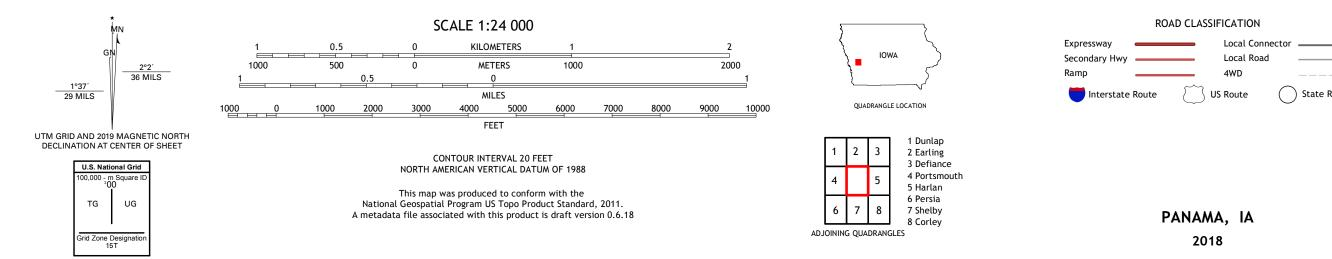
PANAMA QUADRANGLE IOWA - SHELBY COUNTY 7.5-MINUTE SERIES





Produced by the United States Geological Survey North American Datum of 1983 (NAD83) World Geodetic System of 1984 (WGS84). Projection and 1 000-meter grid:Universal Transverse Mercator, Zone 15T This map is not a legal document. Boundaries may be generalized for this map scale. Private lands within government reservations may not be shown. Obtain permission before entering private lands.

Imagery.... Roads..... Names.....NAIP, July 2017 - October 2017U.S. Census Bureau, Not AvailableGNIS, 1979 - 2018



NSN. 76430163633097 NGA REF NO. US GS X 24 K 34078

State Route