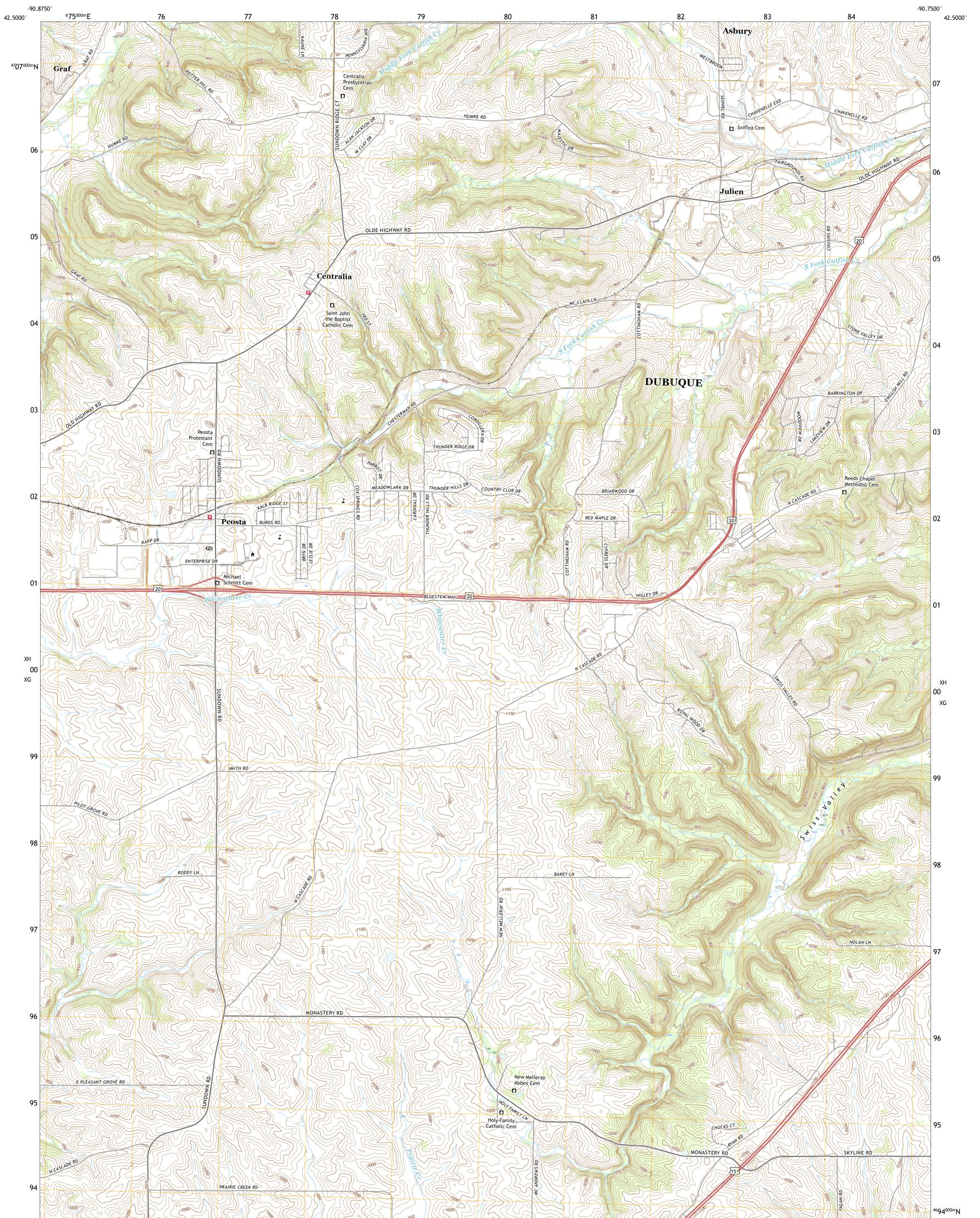
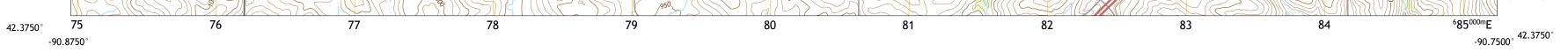




PEOSTA QUADRANGLE IOWA - DUBUQUE COUNTY 7.5-MINUTE SERIES





Produced by the United States Geological Survey North American Datum of 1983 (NAD83) World Geodetic System of 1984 (WGS84). Projection and 1 000-meter grid:Universal Transverse Mercator, Zone 15T This map is not a legal document. Boundaries may be generalized for this map scale. Private lands within government reservations may not be shown. Obtain permission before entering private lands.

 Imagery......NAIP, July 2017 - October 2017

 Roads......NAIP, July 2017 - October 2017

 Roads......Naional Bureau, 2018

 Mydrography......GNIS, 1979 - 2018

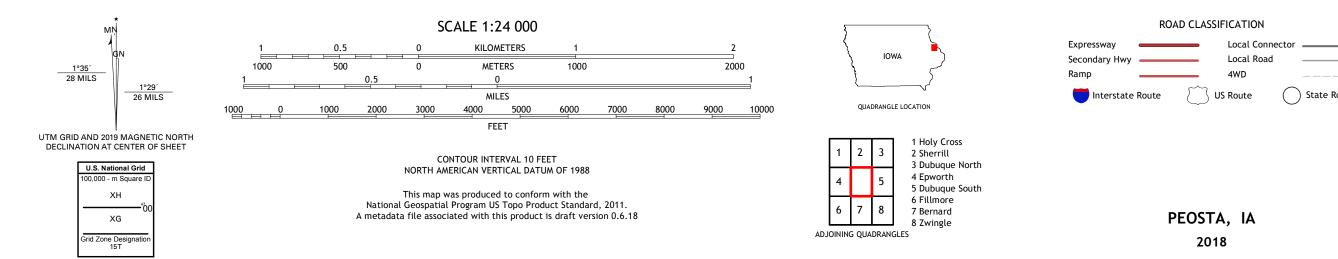
 Hydrography......National Hydrography Dataset, 2005 - 2018

 Contours......National Elevation Dataset, 1999

 Boundaries......Multiple sources; see metadata file 2016 - 2017

 Public Land Survey System.......BLM, 2017

 Wetlands......FWS National Wetlands Inventory 2002 - 2005



NSN. 7643016363108

State Route