
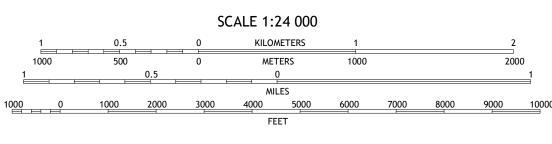
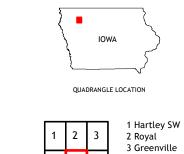


North American Datum of 1983 (NAD83) World Geodetic System of 1984 (WGS84). Projection and 1 000-meter grid:Universal Transverse Mercator, Zone 15T



Grid Zone Designation





ADJOINING QUADRANGLES

4 Sutherland East 5 Sioux Rapids

6 Peterson SW 7 Peterson SE

8 Rembrandt

