
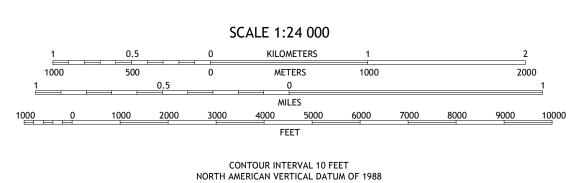


42.7500°

-94.6250°

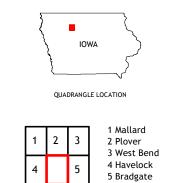


Grid Zone Designation



This map was produced to conform with the National Geospatial Program US Topo Product Standard, 2011.

A metadata file associated with this product is draft version 0.6.18



ADJOINING QUADRANGLES

6 Pocahontas 7 Palmer

8 Gilmore City



<sup>3</sup>77<sup>000m</sup>E

-94.5000° 42.7500°

