
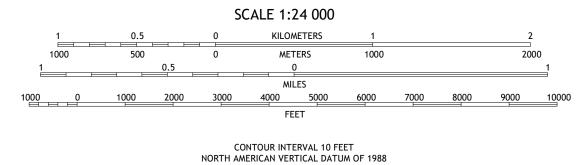


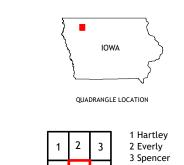
entering private lands.



Grid Zone Designation



This map was produced to conform with the National Geospatial Program US Topo Product Standard.



ADJOINING QUADRANGLES

4 Hartley SW 5 Greenville

8 Sioux Rapids

6 Sutherland East 7 Peterson

