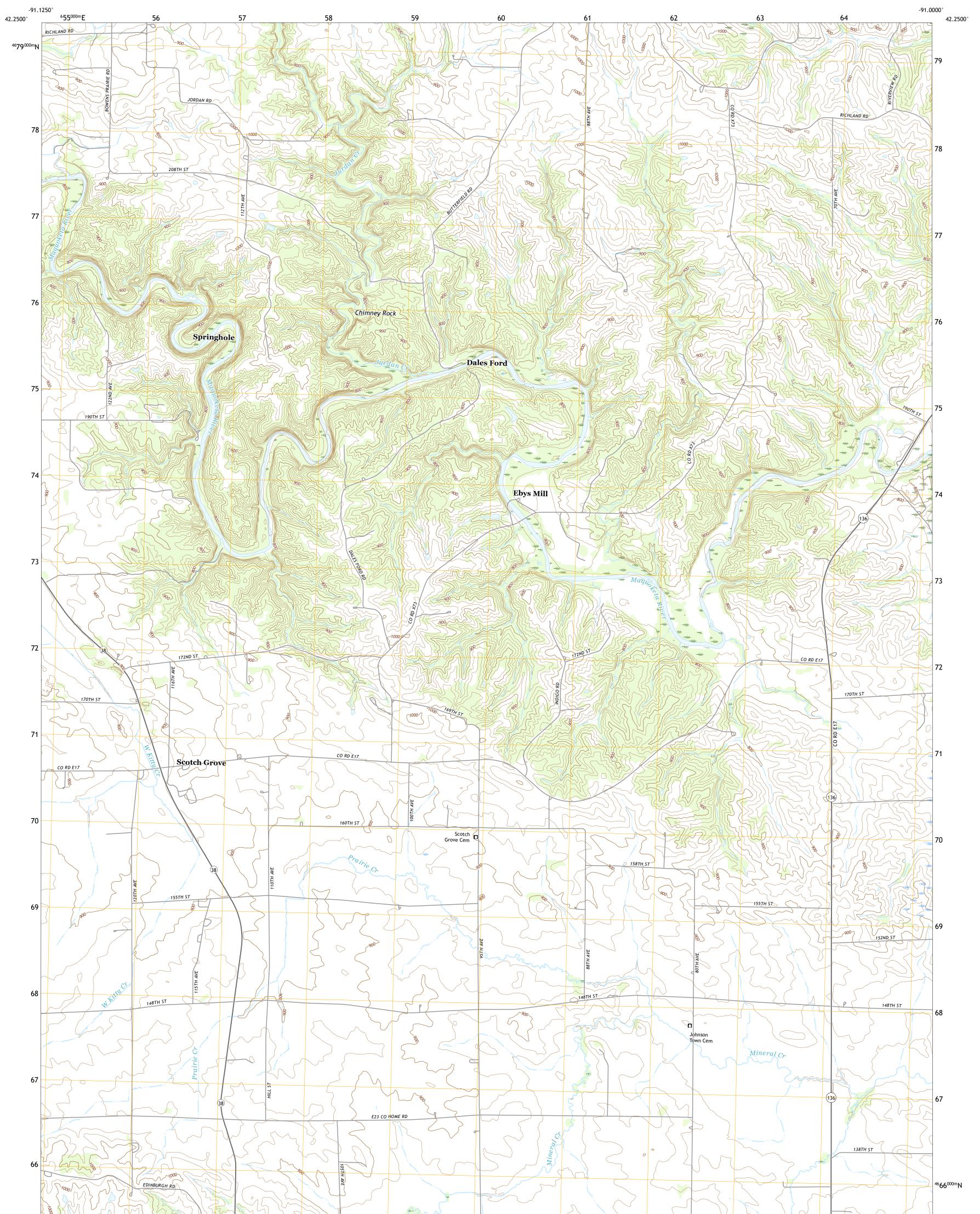



The National Map US Topo

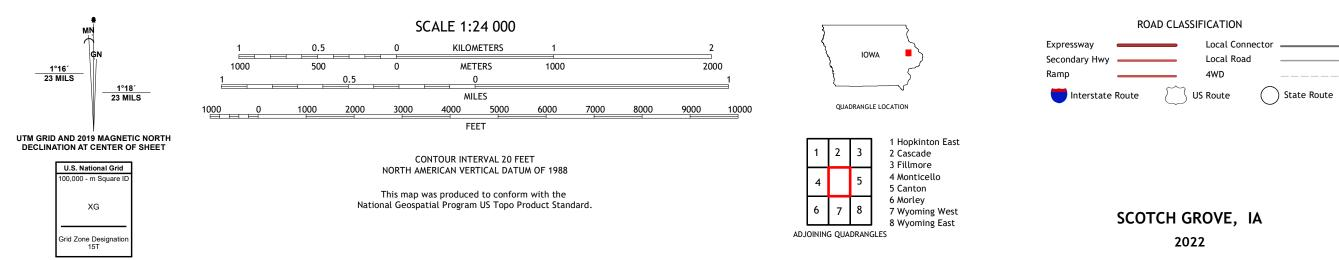
SCOTCH GROVE QUADRANGLE IOWA - JONES COUNTY 7.5-MINUTE SERIES





Produced by the United States Geological Survey North American Datum of 1983 (NAD83) World Geodetic System of 1984 (WGS84). Projection and 1 000-meter grid:Universal Transverse Mercator, Zone 15T This map is not a legal document. Boundaries may be generalized for this map scale. Private lands within government reservations may not be shown. Obtain permission before entering private lands.

Imagery......NAIP, August 2017 - October 2017 Roads......U.S. Census Bureau, 2018 Names......GNIS, 1979 - 2019 Hydrography......National Hydrography Dataset, 2007 - 2021 Contours.....National Elevation Dataset, 2005 Boundaries.....Multiple sources; see metadata file 2019 - 2021 Public Land Survey System.....BLM, 2020 Wetlands.....BLWS National Wetlands Inventory Not Available



NGA REF NO.U S G S X 2 4 K 4 0 2 7 0