


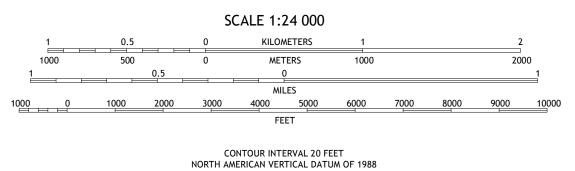
entering private lands.

Imagery.... Roads.....



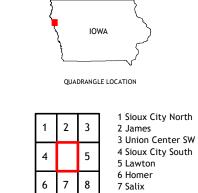
QM

Grid Zone Designation 14T



This map was produced to conform with the National Geospatial Program US Topo Product Standard, 2011.

A metadata file associated with this product is draft version 0.6.18



ADJOINING QUADRANGLES

8 Luton

