


North American Datum of 1983 (NAD83) World Geodetic System of 1984 (WGS84). Projection and 1 000-meter grid:Universal Transverse Mercator, Zone 15T

entering private lands.

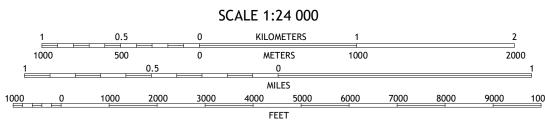
This map is not a legal document. Boundaries may be generalized for this map scale. Private lands within government reservations may not be shown. Obtain permission before

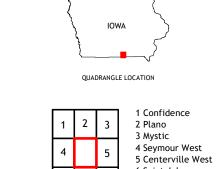


VF

VE

Grid Zone Designation 15T





ADJOINING QUADRANGLES

6 Saint John 7 Lake Thunderhead

8 Mendota

