

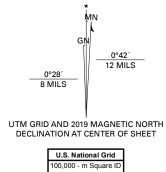
North American Datum of 1983 (NAD83) World Geodetic System of 1984 (WGS84). Projection and 1 000-meter grid:Universal Transverse Mercator, Zone 15T

generalized for this map scale. Private lands within government reservations may not be shown. Obtain permission before

This map is not a legal document. Boundaries may be

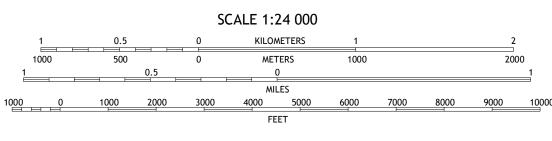
entering private lands.

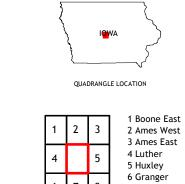
Imagery.... Roads..... Names.....



VG

Grid Zone Designation





ADJOINING QUADRANGLES

7 Polk City

8 Elkhart

