
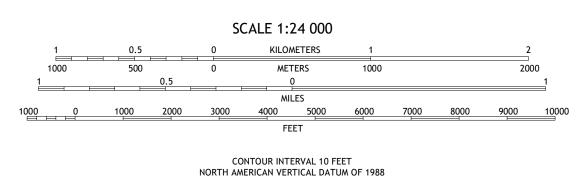


-93.1250°

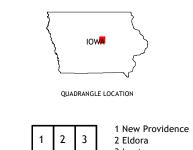


VG

Grid Zone Designation 15T



This map was produced to conform with the National Geospatial Program US Topo Product Standard.



ADJOINING QUADRANGLES

4 State Center NW 5 Conrad West

6 State Center

8 Marshalltown

7 LaMoille

