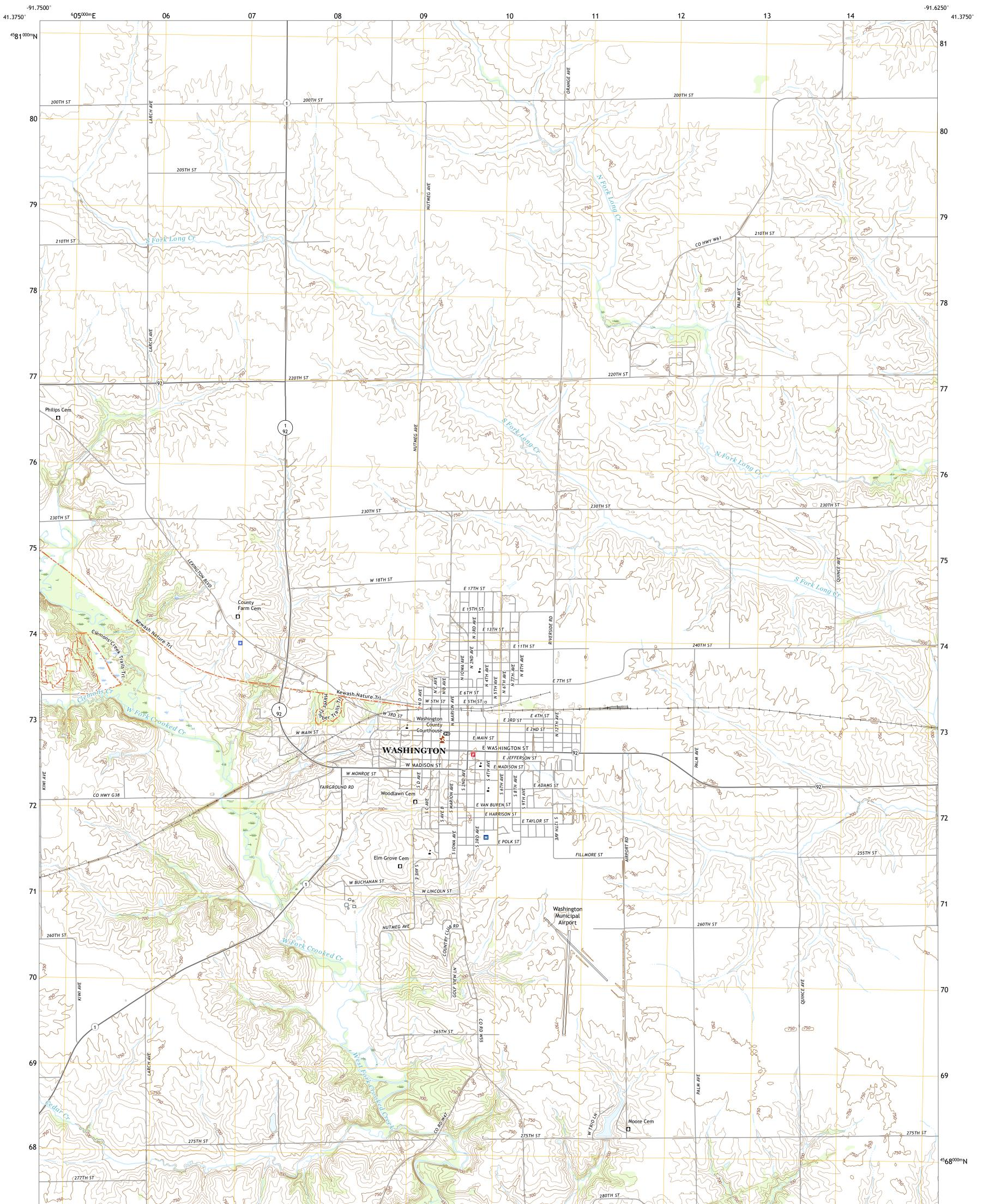





WASHINGTON QUADRANGLE IOWA - WASHINGTON COUNTY 7.5-MINUTE SERIES





Produced by the United States Geological Survey North American Datum of 1983 (NAD83) World Geodetic System of 1984 (WGS84). Projection and 1 000-meter grid:Universal Transverse Mercator, Zone 15T This map is not a legal document. Boundaries may be generalized for this map scale. Private lands within government reservations may not be shown. Obtain permission before entering private lands.

 Imagery......NAIP, July 2017 - October 2017

 Roads.....U.S.
 Census
 Bureau, 2018

 Names......GNIS, 2008 - 2021

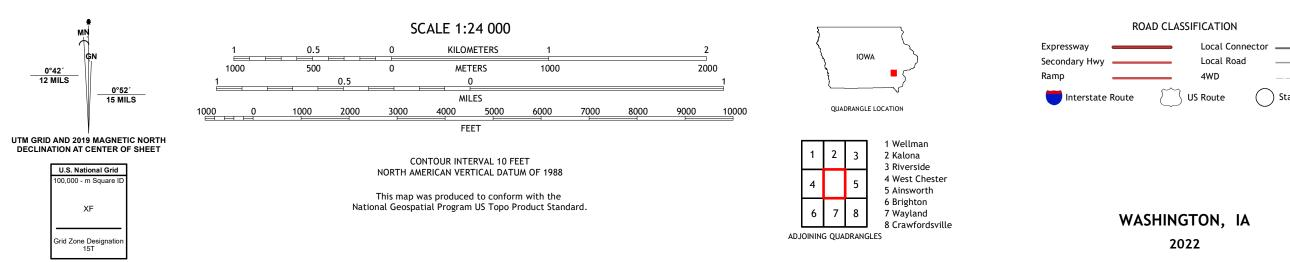
 Hydrography....National Hydrography Dataset, 2006 - 2018

 Contours.....National Elevation Dataset, 2006

 Boundaries.....Multiple sources; see metadata file 2019 - 2021

 Public Land Survey System......BLM, 2020

 Wetlands.....FWS National Wetlands Inventory Not Available





State Route