


National

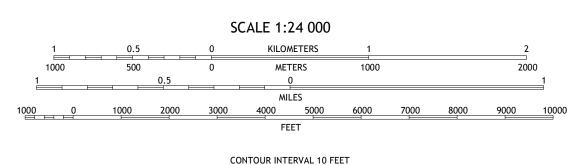
Wetlands



WH

WG

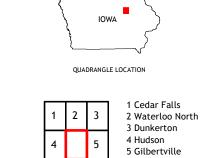
Grid Zone Designati 15T



NORTH AMERICAN VERTICAL DATUM OF 1988

This map was produced to conform with the National Geospatial Program US Topo Product Standard, 2011.

A metadata file associated with this product is draft version 0.6.18



ADJOINING QUADRANGLES

6 Buckingham 7 Eagle Center

8 La Porte City

