


This map is not a legal document. Boundaries may be

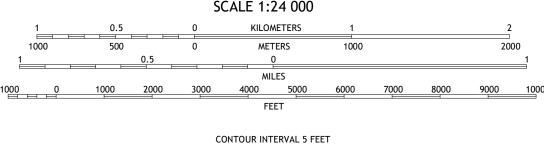
entering private lands.

generalized for this map scale. Private lands within government reservations may not be shown. Obtain permission before



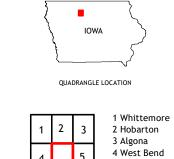
UH

Grid Zone Designation



NORTH AMERICAN VERTICAL DATUM OF 1988

This map was produced to conform with the National Geospatial Program US Topo Product Standard.



ADJOINING QUADRANGLES

5 Saint Joseph

6 Bradgate

8 Livermore

7 Bode

