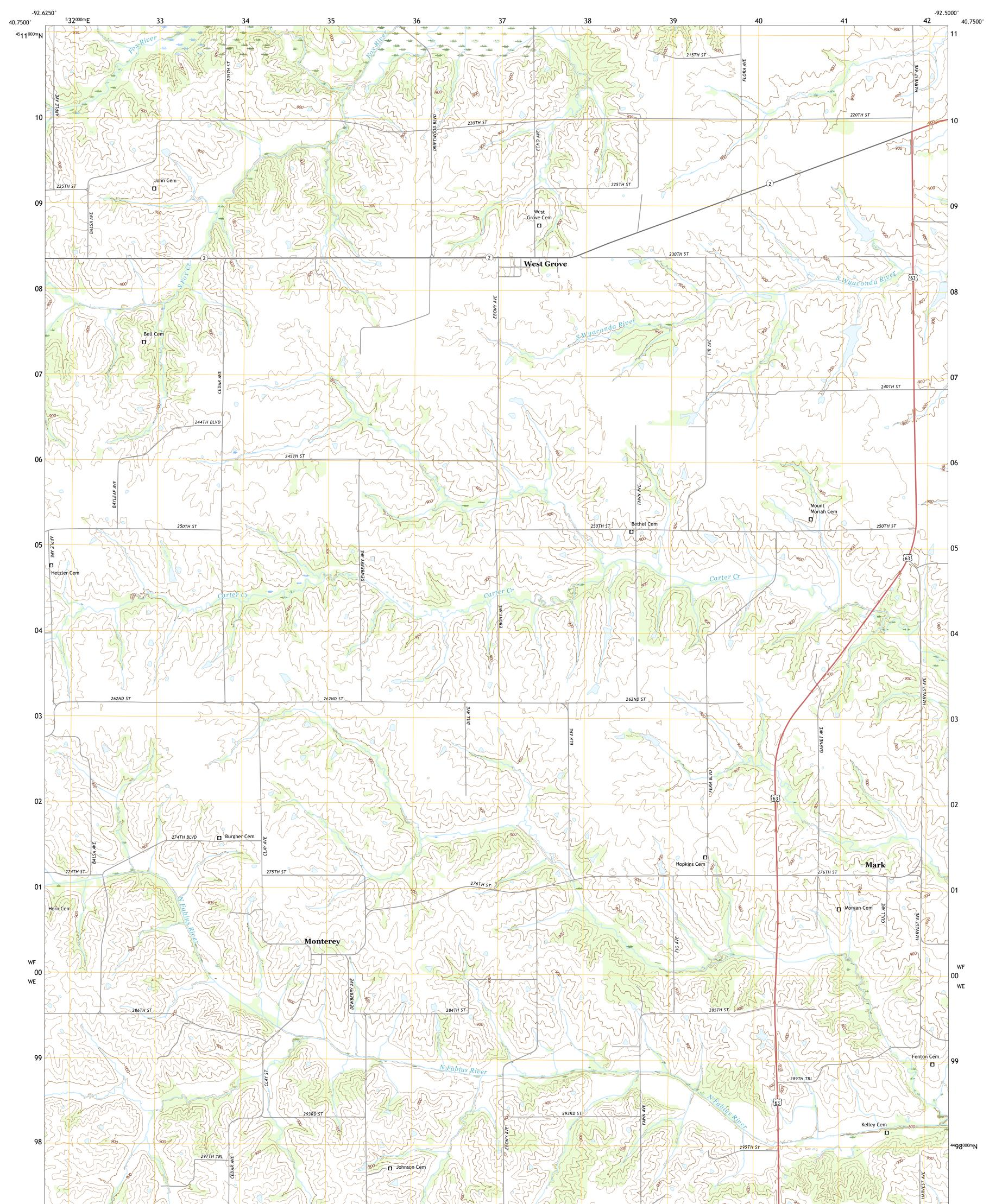
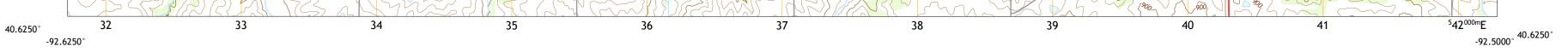


U.S. DEPARTMENT OF THE INTERIOR U.S. GEOLOGICAL SURVEY



WEST GROVE QUADRANGLE IOWA - DAVIS COUNTY 7.5-MINUTE SERIES





Produced by the United States Geological Survey North American Datum of 1983 (NAD83) World Geodetic System of 1984 (WGS84). Projection and 1 000-meter grid:Universal Transverse Mercator, Zone 15T This map is not a legal document. Boundaries may be generalized for this map scale. Private lands within government reservations may not be shown. Obtain permission before entering private lands.

lmagery..... Roads..... Names.....NAIP, August 2017 - October 2017U.S. Census Bureau, 2015 - 2018GNIS, 1979 - 2019

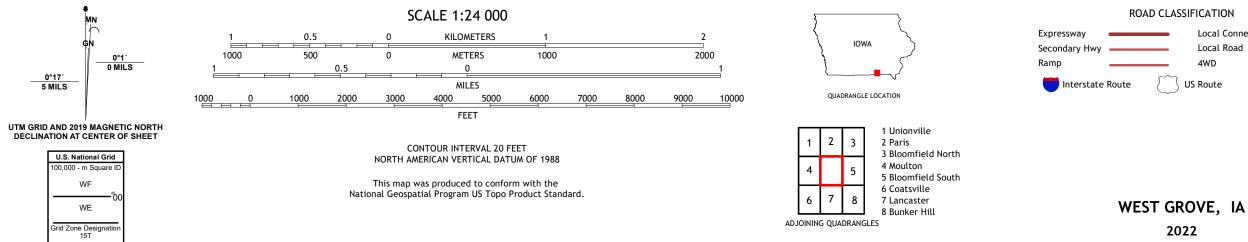
 National
 Hydrography
 Dataset, 2002 - 2018

 Contours
 National
 Elevation
 Dataset, 2006

 Boundaries
 Multiple
 sources; see
 metadata
 file
 2019 - 2021

 Public
 Land
 Survey
 System
 BLM, 2020

 Wetlands
 FWS
 National
 Wetlands
 Inventory
 Not
 Available





2022

