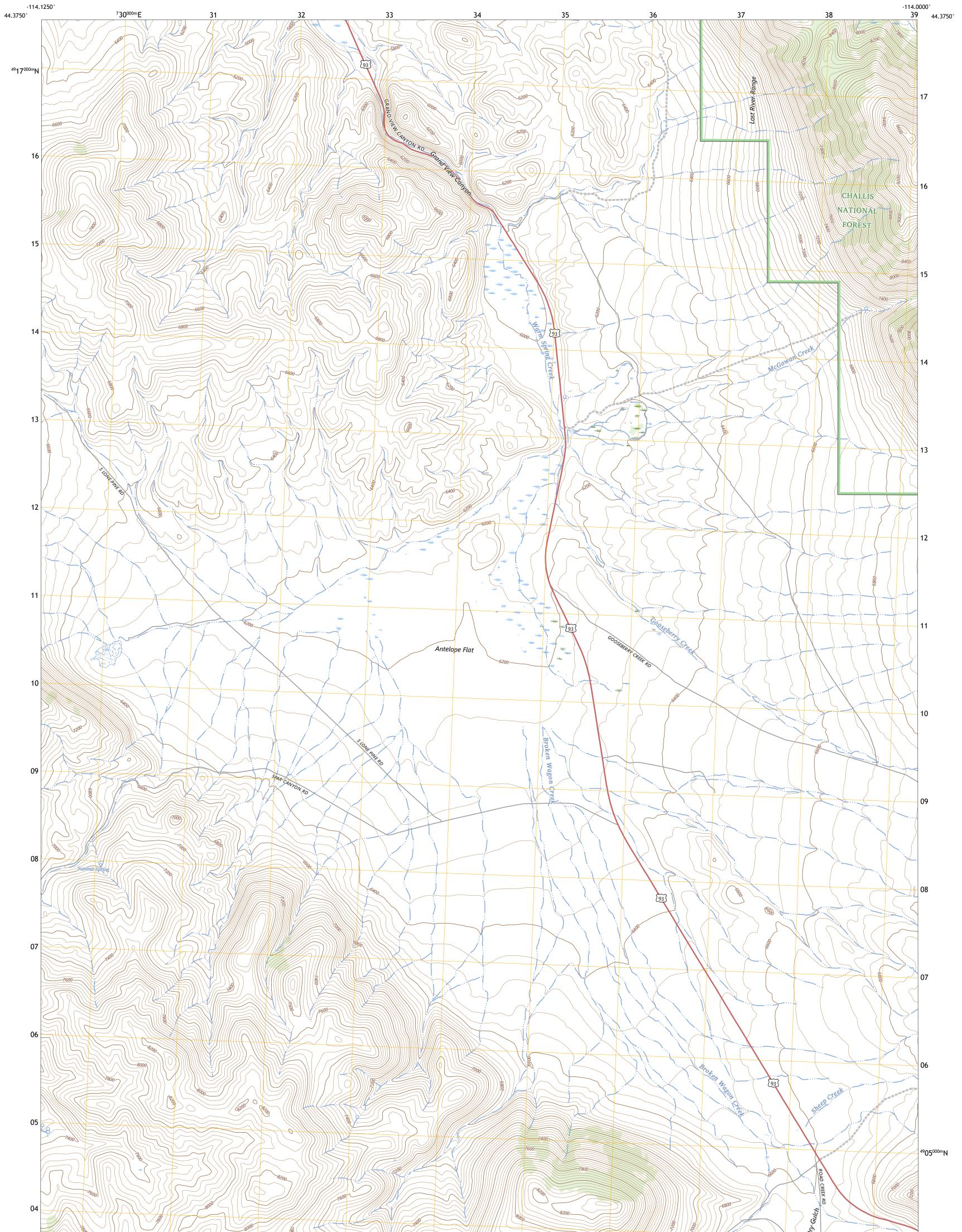


U.S. DEPARTMENT OF THE INTERIOR U.S. GEOLOGICAL SURVEY



POREST STRUCE

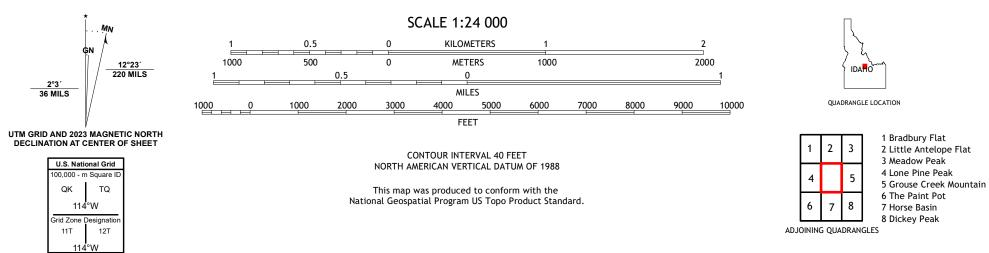
ANTELOPE FLAT QUADRANGLE IDAHO - CUSTER COUNTY 7.5-MINUTE SERIES



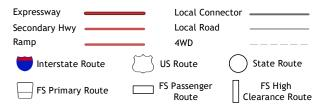


Produced by the United States Geological Survey North American Datum of 1983 (NAD83) World Geodetic System of 1984 (WGS84). Projection and 1 000-meter grid:Universal Transverse Mercator, Zone 11T This map is not a legal document. Boundaries may be generalized for this map scale. Private lands within government reservations may not be shown. Obtain permission before entering private lands.

Imagery......NAIP, August 2019 - October 2019 Roads......NAIP, August 2019 - October 2019 Roads......NAIP, August 2019 - October 2019 Roads within US Forest Service Lands.......FSTopo Data with limited Forest Service updates, 2013 - 2013 Names.......GNIS, 1979 - 2021 Hydrography......Sational Hydrography Dataset, 2002 - 2022 Contours......Multiple sources; see metadata file 2017 - 2022 Public Land Survey System.......BLM, 2019 Wetlands......BLM, 2019



ROAD CLASSIFICATION





ANTELOPE FLAT, ID

2024