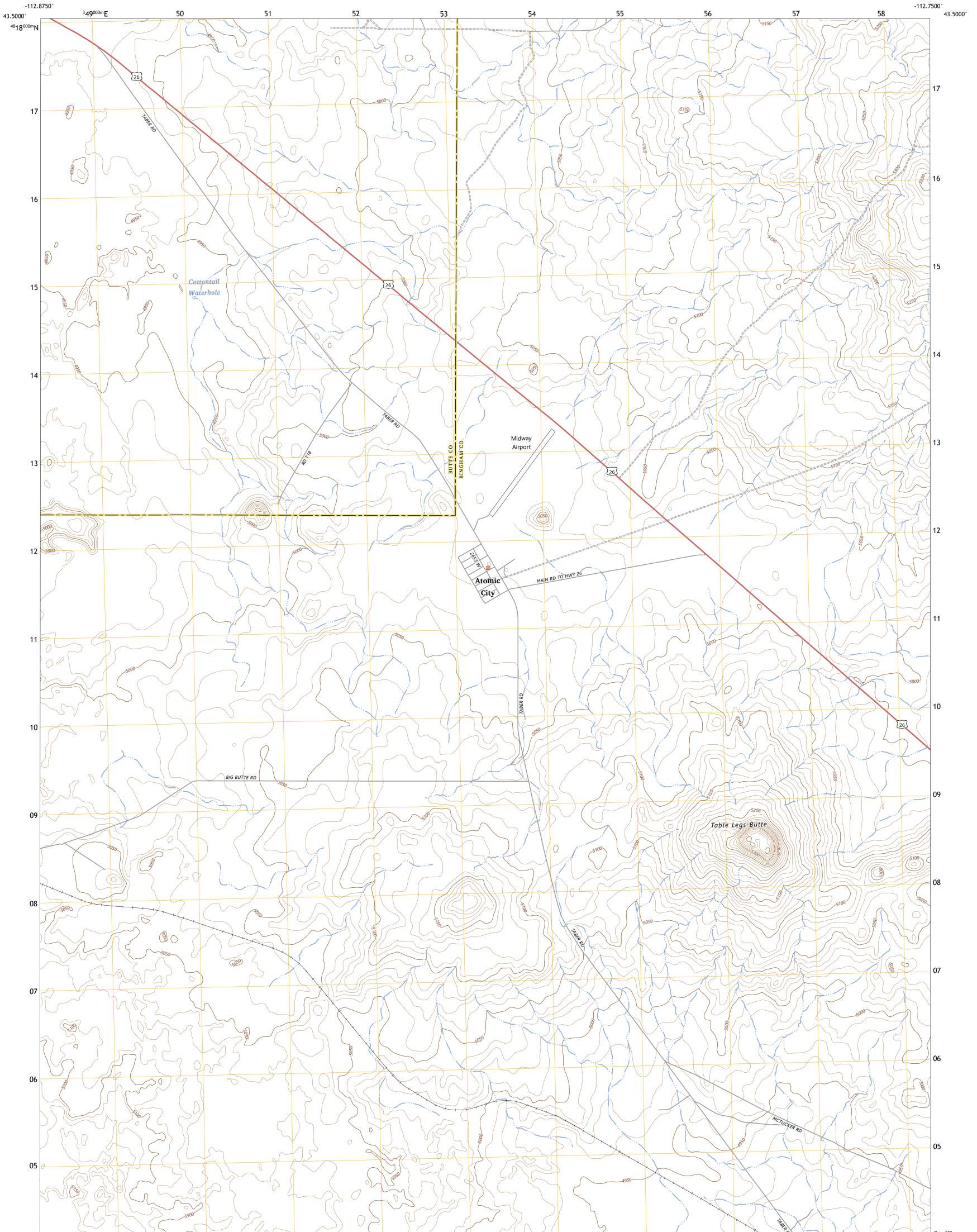
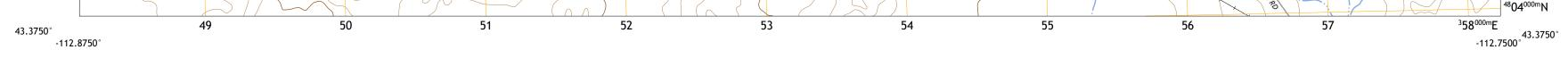


U.S. DEPARTMENT OF THE INTERIOR U.S. GEOLOGICAL SURVEY



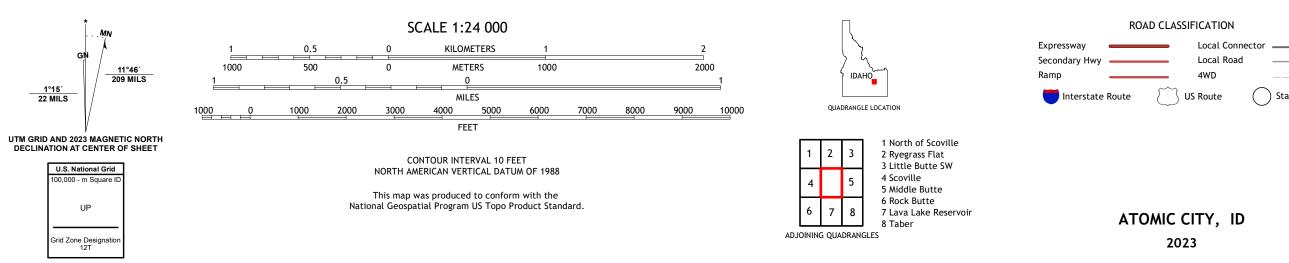
ATOMIC CITY QUADRANGLE IDAHO 7.5-MINUTE SERIES





Produced by the United States Geological Survey North American Datum of 1983 (NAD83) World Geodetic System of 1984 (WGS84). Projection and 1 000-meter grid:Universal Transverse Mercator, Zone 12T This map is not a legal document. Boundaries may be generalized for this map scale. Private lands within government reservations may not be shown. Obtain permission before entering private lands.

Imagery......NAIP, October 2019 - October 2019 Roads......U.S. Census Bureau, 2016 Names......GNIS, 1979 - 2023 Hydrography......GNIS, 1979 - 2023 Contours.....National Hydrography Dataset, 2002 - 2020 Contours.....National Elevation Dataset, 2002 Boundaries.....Multiple sources; see metadata file 2021 - 2022 Public Land Survey System.....BLM, 2019 Wetlands.....BLM, 2019





State Route