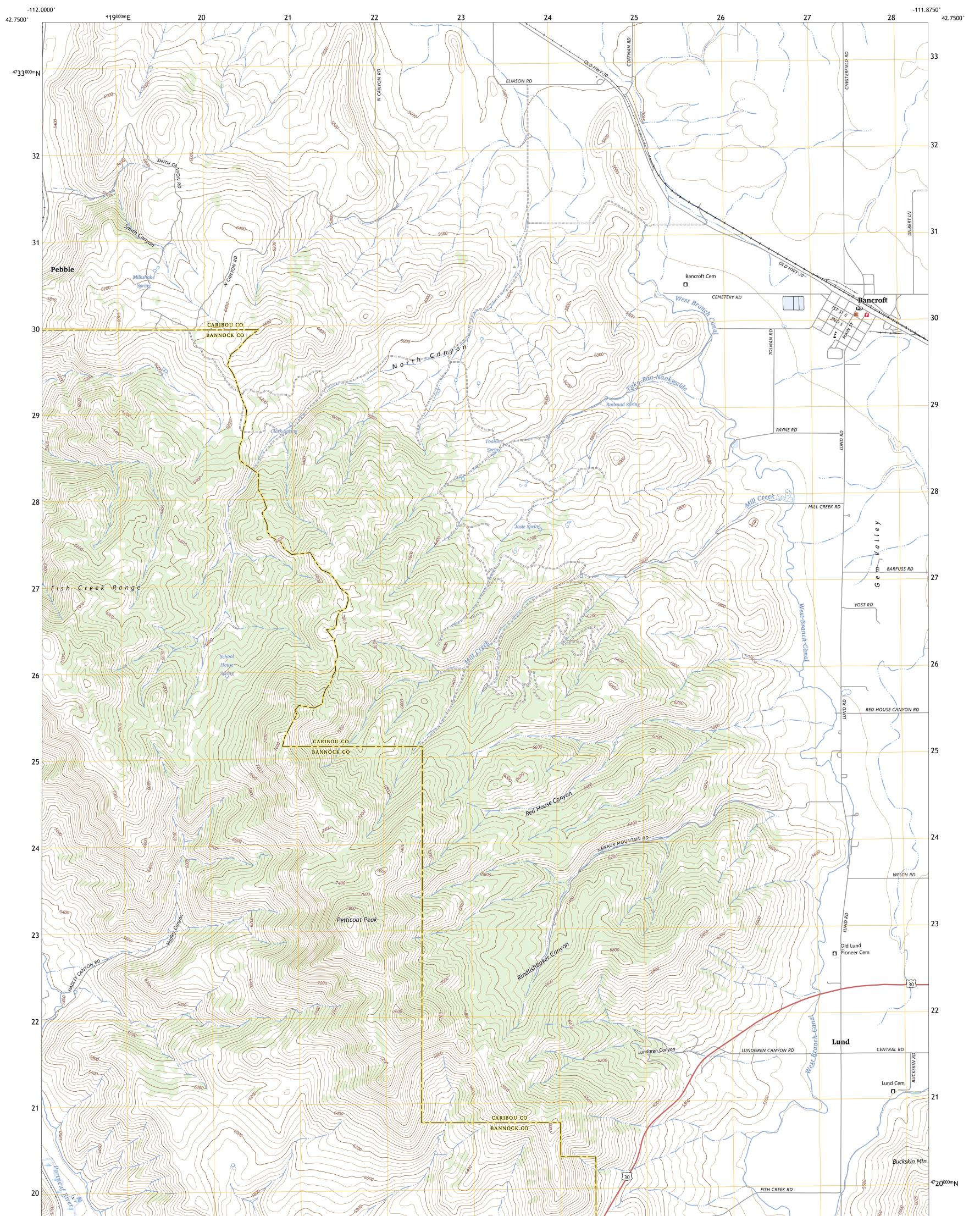
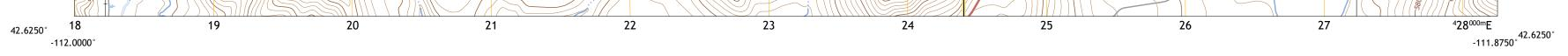


U.S. DEPARTMENT OF THE INTERIOR U.S. GEOLOGICAL SURVEY



BANCROFT QUADRANGLE IDAHO 7.5-MINUTE SERIES





Produced by the United States Geological Survey North American Datum of 1983 (NAD83) World Geodetic System of 1984 (WGS84). Projection and 1 000-meter grid:Universal Transverse Mercator, Zone 12T This map is not a legal document. Boundaries may be generalized for this map scale. Private lands within government reservations may not be shown. Obtain permission before entering private lands.

 Imagery......NAIP, July 2019 - July 2019

 Roads......NAIP, July 2019 - July 2019

 Roads......Naipartering

 Names.......GNIS, 1979 - 2023

 Hydrography......GNIS, 1979 - 2023

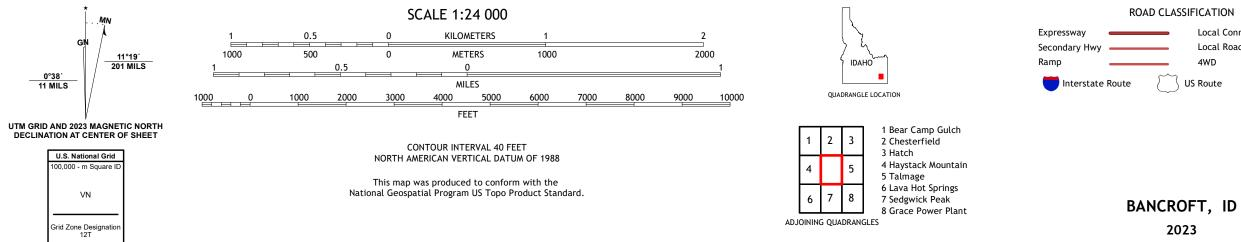
 Hydrography......National Hydrography Dataset, 2002 - 2022

 Contours......National Elevation Dataset, 2001

 Boundaries......Multiple sources; see metadata file 2021 - 2022

 Public Land Survey System.......BLM, 2019

 Wetlands......FWS National Wetlands Inventory 1980 - 1980



ROAD CLASSIFICATION Local Connector Local Road 4WD US Route State Route

