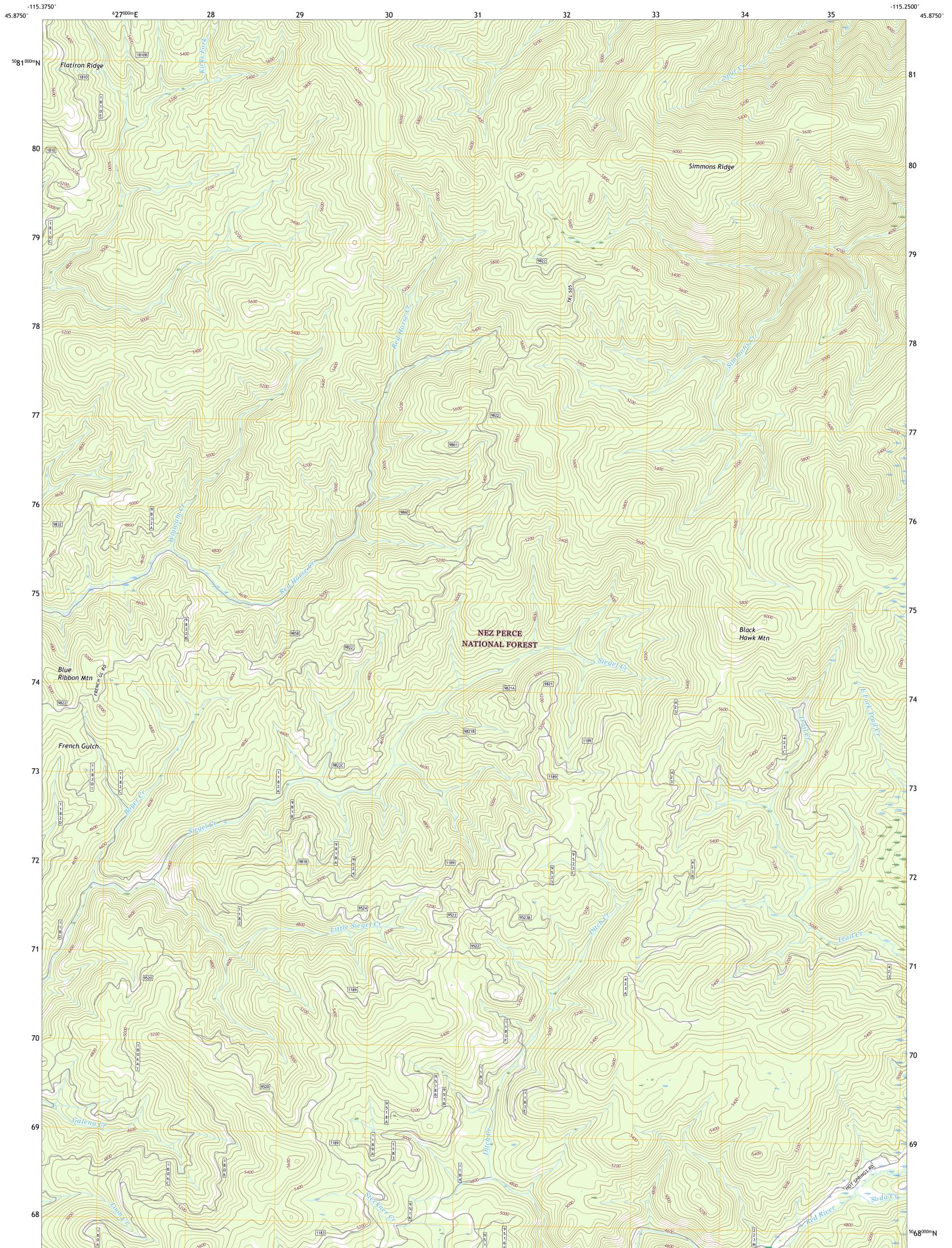





BLACK HAWK MOUNTAIN QUADRANGLE IDAHO - IDAHO COUNTY 7.5-MINUTE SERIES

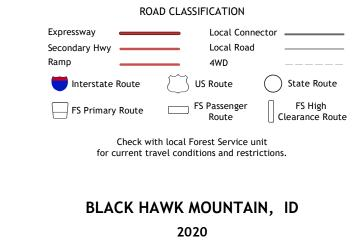




Produced by the United States Geological Survey North American Datum of 1983 (NAD83) World Geodetic System of 1984 (WGS84). Projection and 1 000-meter grid:Universal Transverse Mercator, Zone 11T This map is not a legal document. Boundaries may be generalized for this map scale. Private lands within government reservations may not be shown. Obtain permission before entering private lands.

Imagery	NAIP, October 2017 - January 2018
Roads	
Roads within US Forest	t Service LandsFSTopo Data
	with limited Forest Service updates, 2013
Names	GNIS, 1979 - 2020
Hydrography	National Hydrography Dataset, 1899 - 2019
Contours	National Elevation Dataset, 1999 - 2000
BoundariesMultiple	sources; see metadata file 2017 - 2018
Public Land Survey Syst	temBLM, 2019
WetlandsFWS	National Wetlands Inventory 1980 - 1981





1 Lick Point 2 Anderson Butte

3 Vermilion Peak 4 Elk City 5 Sable Hill

8 Boston Mountain

6 Moose Butte 7 Trapper Creek

