


National

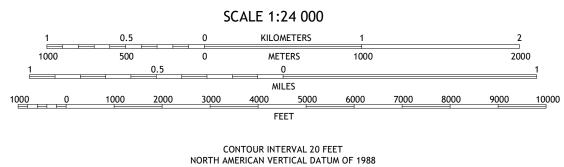
Wetlands

Public Land Survey System.....
Wetlands......FWS Natio



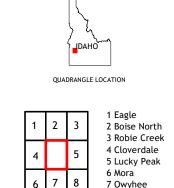
Grid Zone Designati 11T

....BLM, 2019



This map was produced to conform with the National Geospatial Program US Topo Product Standard, 2011.

A metadata file associated with this product is draft version 0.6.18



ADJOINING QUADRANGLES

8 Indian Creek Reservoir

