


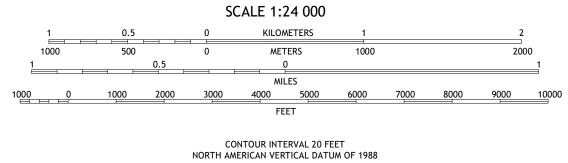


Produced by the United States Geological Survey

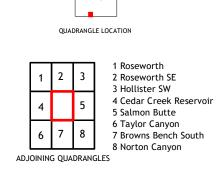


PG

Grid Zone Designation



This map was produced to conform with the National Geospatial Program US Topo Product Standard, 2011. A metadata file associated with this product is draft version 0.6.18



Secondary Hwy

Interstate Route

ROAD CLASSIFICATION

US Route

Local Road