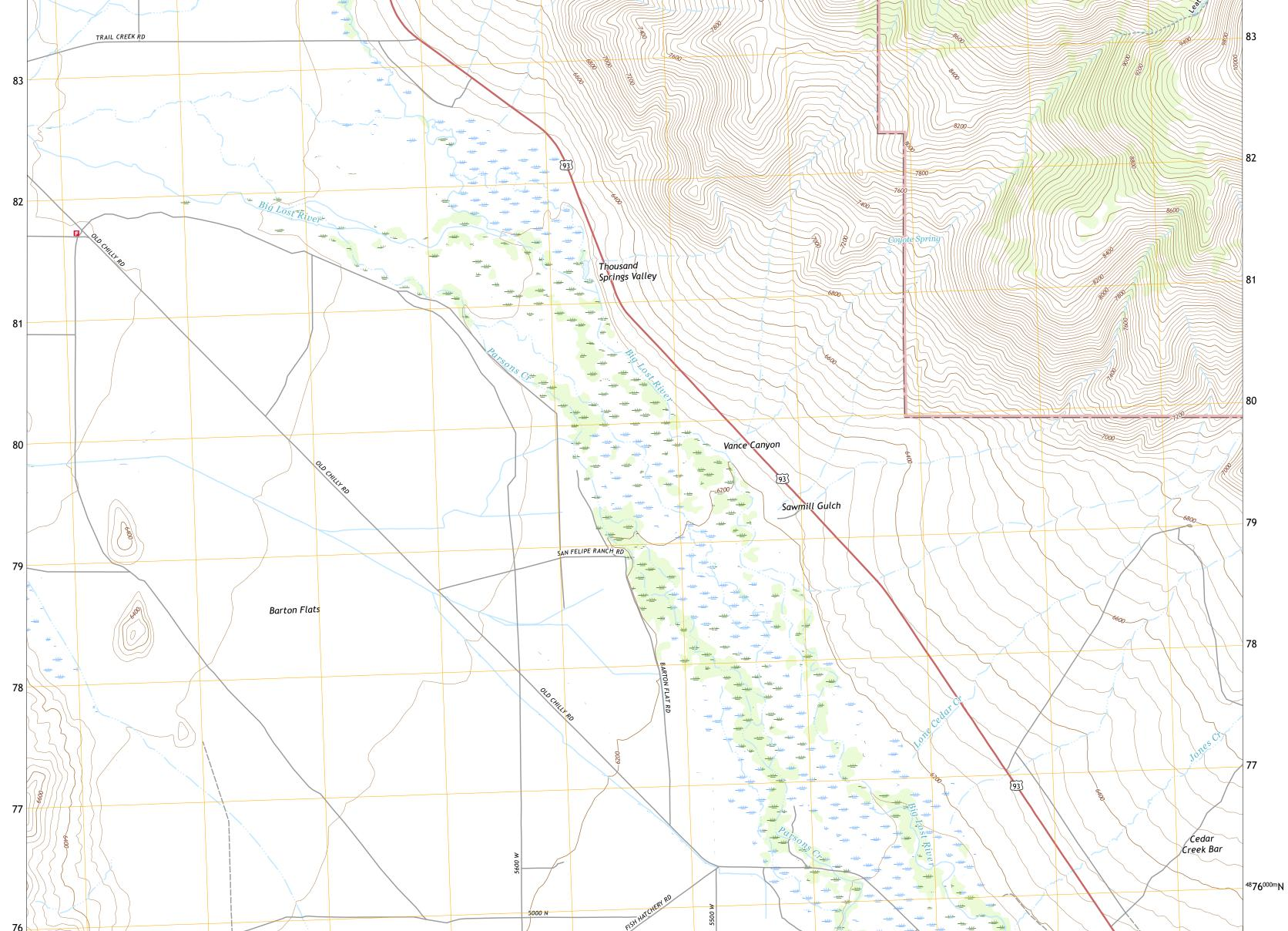


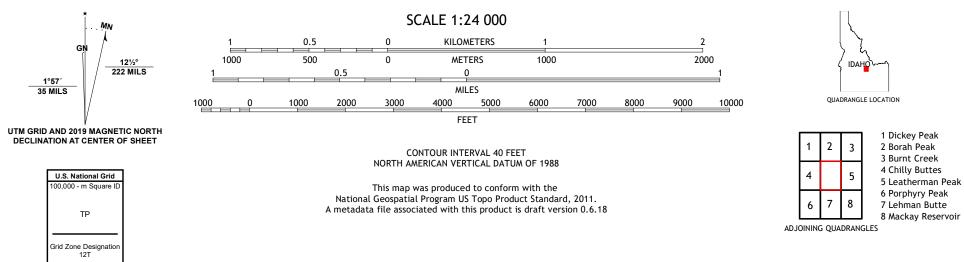
ELKHORN CREEK QUADRANGLE IDAHO - CUSTER COUNTY 7.5-MINUTE SERIES

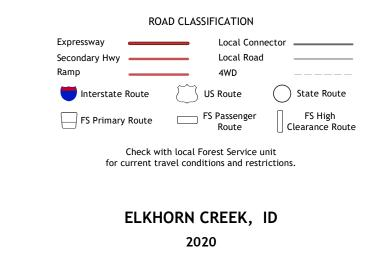




Produced by the United States Geological Survey North American Datum of 1983 (NAD83) World Geodetic System of 1984 (WGS84). Projection and 1 000-meter grid:Universal Transverse Mercator, Zone 12T This map is not a legal document. Boundaries may be generalized for this map scale. Private lands within government reservations may not be shown. Obtain permission before entering private lands.

Imagery......NAIP, August 2017 - January 2018 Roads......U.S. Census Bureau, 2016 Roads within US Forest Service Lands.......FSTopo Data with limited Forest Service updates, Not Available Names......GNIS, 1979 - 2020 Hydrography......Sational Hydrography Dataset, 2002 - 2019 Contours.....National Elevation Dataset, 2002 Boundaries......Multiple sources; see metadata file 2017 - 2018 Public Land Survey System.......BLM, 2019 Wetlands......BLM, 2019





NSN. 76430163638224K14039