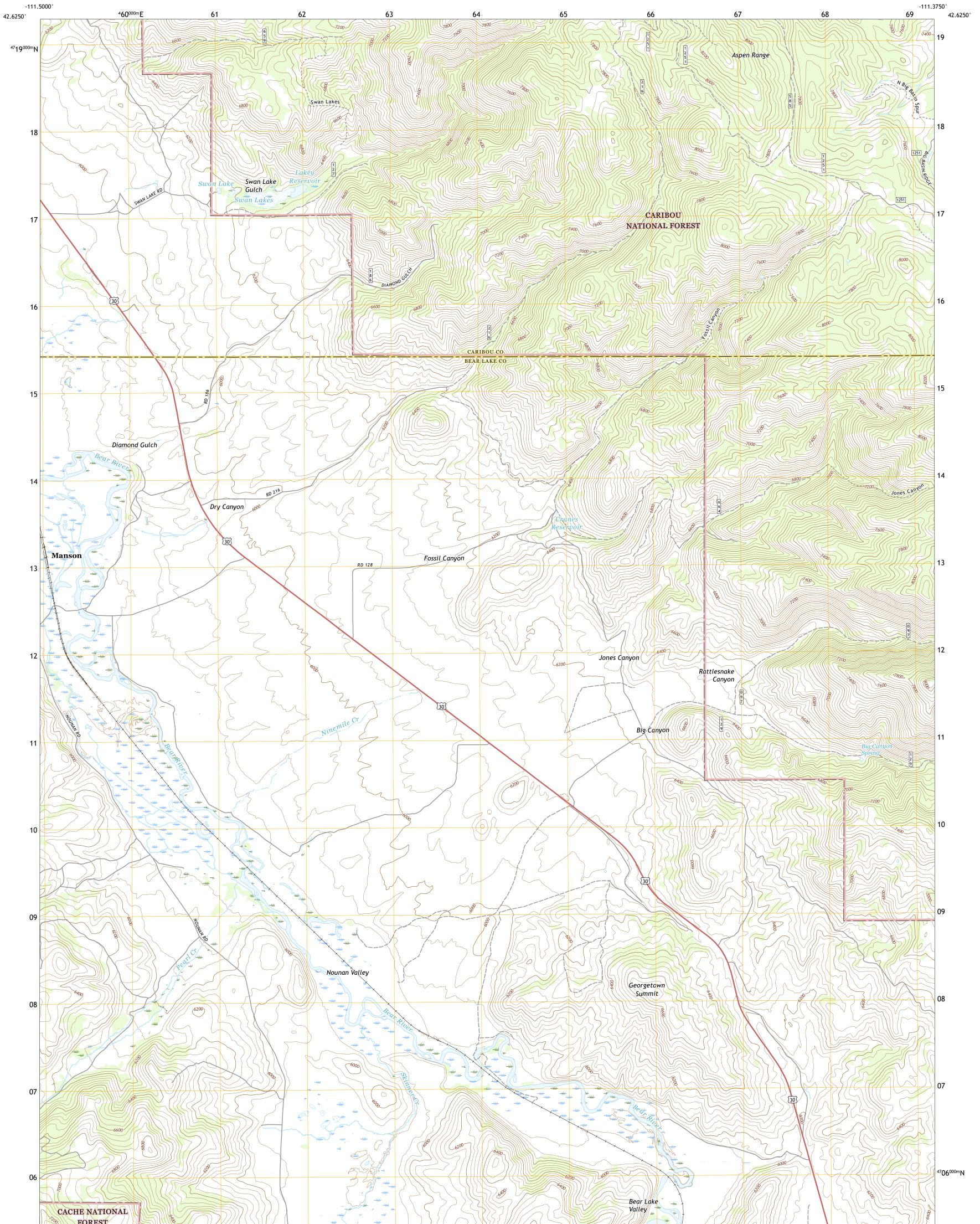
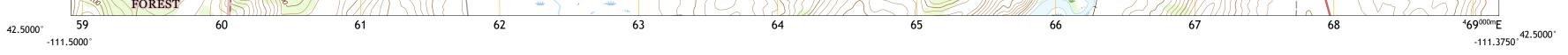




ULST SPACE


FOSSIL CANYON QUADRANGLE IDAHO 7.5-MINUTE SERIES

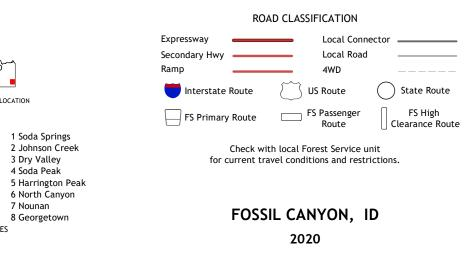




Produced by the United States Geological Survey North American Datum of 1983 (NAD83) World Geodetic System of 1984 (WGS84). Projection and 1 000-meter grid:Universal Transverse Mercator, Zone 12T This map is not a legal document. Boundaries may be generalized for this map scale. Private lands within government reservations may not be shown. Obtain permission before entering private lands.

Imagery	NAIP, September 2017 - January 2018				
Roads	U.S.	Census	Bureau,	2016	UTN
Roads within US Forest Service	ce Lands		FSTopo	Data	DE
	with limit	ed Forest Se	ervice updates,	2013	
Names			GNIS, 1979 -	2020	
HydrographyNati	ional Hydro	ography Dat	aset, 2002 -	2020	
Contours	National	Elevation	Dataset,	2019	
BoundariesMultiple sources;	; see m	etadata fi	le 2017 -	2018	
Public Land Survey System			BLM,	2019	
WetlandsFWS Nationa	al We	tlands	Inventory	1980	





7 Nounan

NSN. 7643016363869 NGA REF NO. US GS X 24 K 16061