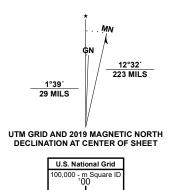


National

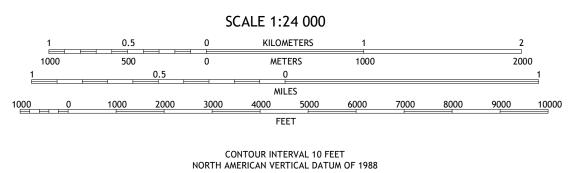
Public Land Survey System..... Wetlands.....FWS Nation



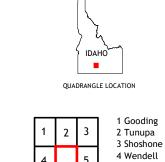
QH

PH

Grid Zone Designati 11T



This map was produced to conform with the National Geospatial Program US Topo Product Standard, 2011. A metadata file associated with this product is draft version 0.6.18



ADJOINING QUADRANGLES

5 Shoshone SW

7 Jerome

8 Falls City

6 Niagara Springs

