


Produced by the United States Geological Survey

North American Datum of 1983 (NAD83)

World Geodetic System of 1984 (WGS84). Projection and
1 000-meter grid:Universal Transverse Mercator, Zone 11T

This map is not a legal document. Boundaries may be
generalized for this map scale. Private lands within government
reservations may not be shown. Obtain permission before
entering private lands.

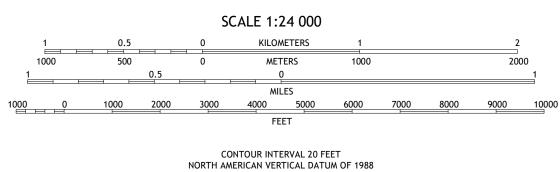
Imagery.......NAIP, August 2019 - August 2019
Roads.......NAIP, August 2019 - August 2019
Roads........GNIS, 1979 - 2023
Hydrography.........Mational Hydrography Dataset, 2002 - 2023
Contours.......National Elevation Dataset, 2022
Boundaries......Multiple sources; see metadata file 2021 - 2022
Public Land Survey System...........BLM, 2019
Wetlands......FWS National Wetlands Inventory 1081



NP

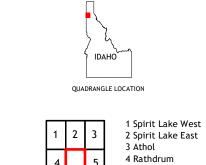
NN

Grid Zone Designati 11T



This map was produced to conform with the

National Geospatial Program US Topo Product Standard.



ADJOINING QUADRANGLES

5 Hayden Lake

7 Coeur D'Alene

8 Fernan Lake

6 Post Falls

