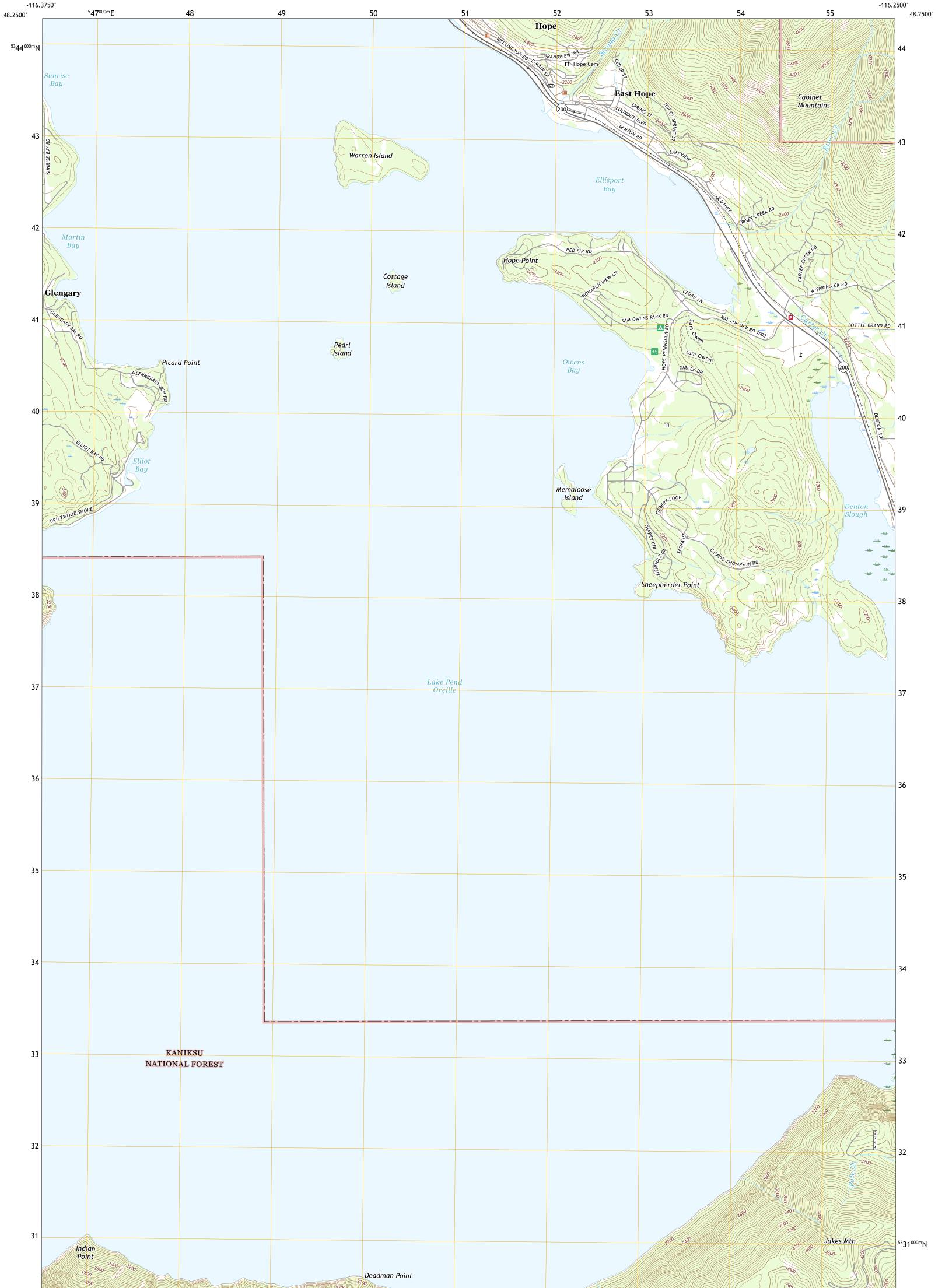





PORTEST SEPARE


HOPE QUADRANGLE IDAHO - BONNER COUNTY 7.5-MINUTE SERIES

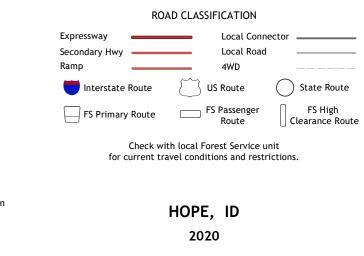




Produced by the United States Geological Survey North American Datum of 1983 (NAD83) World Geodetic System of 1984 (WGS84). Projection and 1 000-meter grid:Universal Transverse Mercator, Zone 11U This map is not a legal document. Boundaries may be generalized for this map scale. Private lands within government reservations may not be shown. Obtain permission before entering private lands.

Roads					U.S.	Census	Bureau,	2016
Roads	within	US	Forest	Service	Lands		FSTopo	Data
		with limited Forest Service update					rvice updates	, 2013
Names							GNIS, 1979	- 2020
Hydrogra	phy			Natio	nal Hydro	graphy Da	taset, 2002 -	2019
Contours					.National	Elevation I	Dataset, 2001	- 2012
Boundari	es	M	ultiple	sources;	see me	etadata fi	le 2017 -	2018
Public	Land	Survey	Syster	n			BLM,	2019
Wetlands		F	ws	National	Wet	ands	Inventory	1981





NSN. 7 6 4 3 0 1 6 3 6 4 0 1 7 NGA REF NO. US GSX24 K 2 0 9 6 0