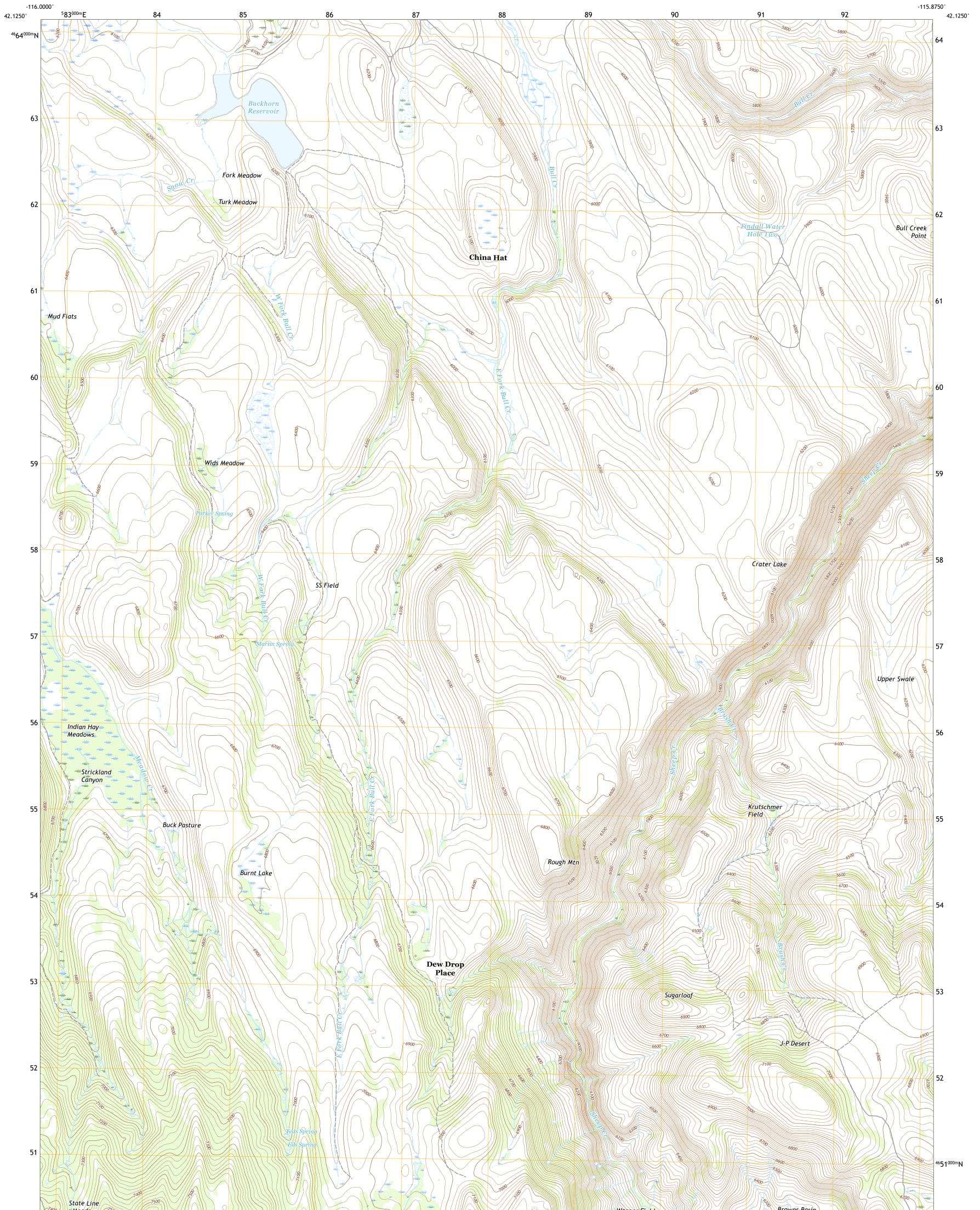
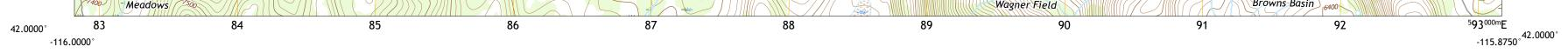




INDIAN HAY MEADOWS QUADRANGLE IDAHO - OWYHEE COUNTY 7.5-MINUTE SERIES





Produced by the United States Geological Survey North American Datum of 1983 (NAD83) World Geodetic System of 1984 (WGS84). Projection and 1 000-meter grid:Universal Transverse Mercator, Zone 11T This map is not a legal document. Boundaries may be generalized for this map scale. Private lands within government reservations may not be shown. Obtain permission before entering private lands.

 Imagery......NAIP, August 2017 - January 2018

 Roads......NAIP, August 2017 - January 2018

 Roads......Naiperstand

 U.S.
 Census

 Bureau,
 2016

 Names.......GNIS, 1979 - 2020

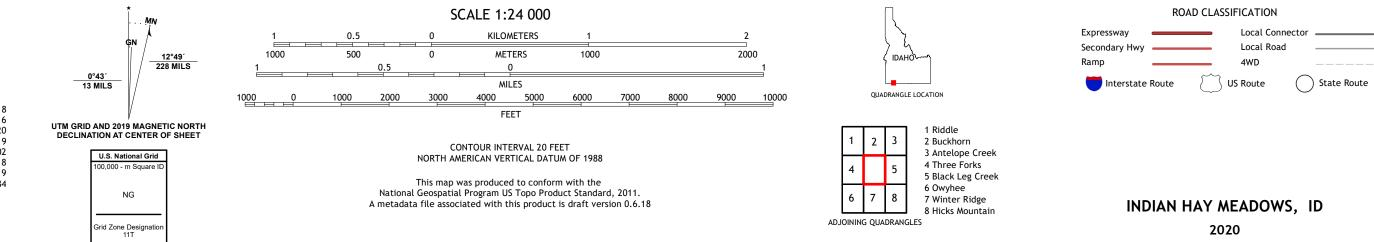
 Hydrography.....National Hydrography Dataset,
 2004 - 2019

 Contours.....National Elevation Dataset,
 2002

 Boundaries.....Multiple sources; see metadata file 2017 - 2018

 Public Land Survey System......BLM,
 2019

 Wetlands......FWS
 National
 Wetlands



NSN. 7 6 4 3 0 1 6 3 6 4 0 5 6 NGA REF NO. US GSX24 K21824