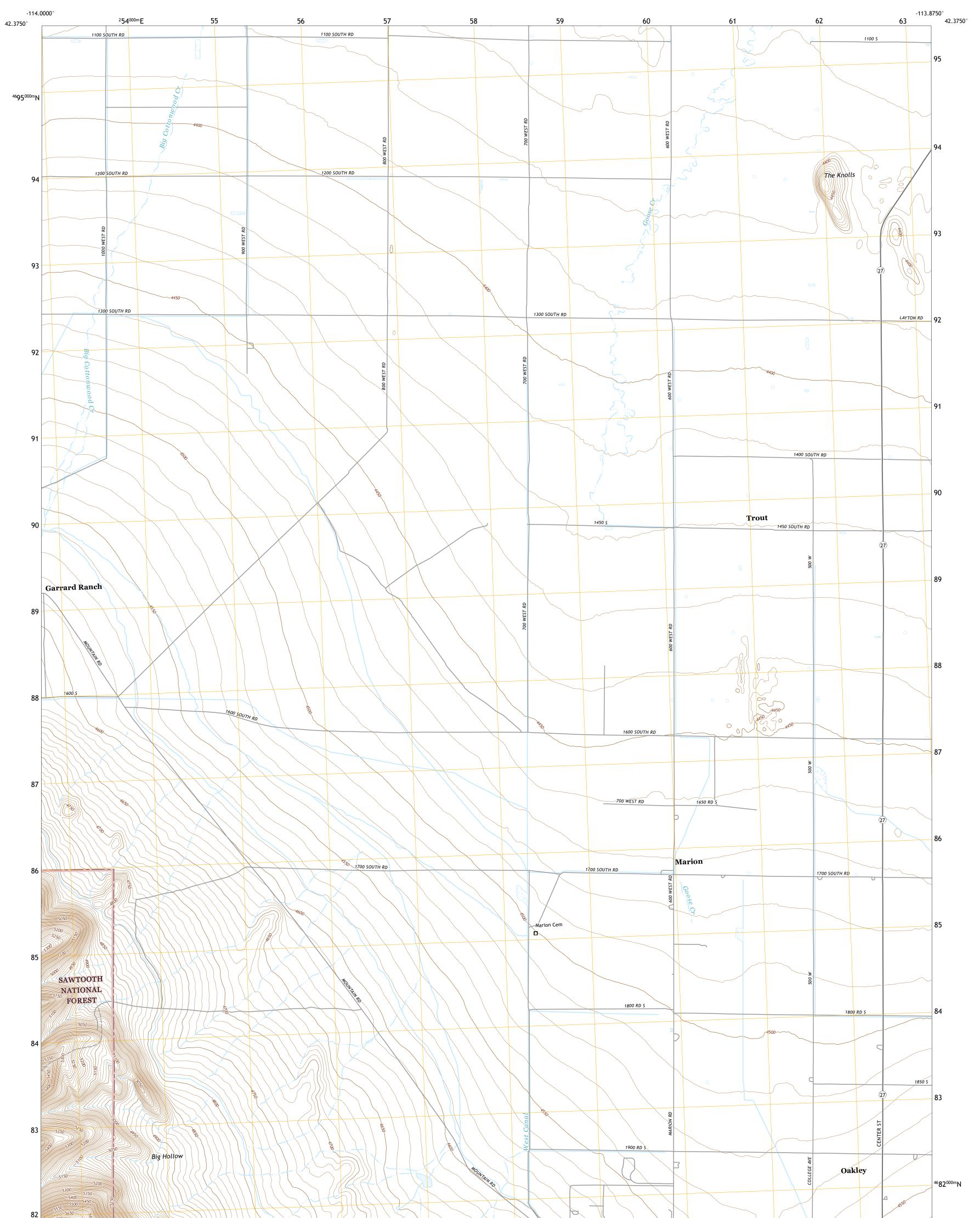


The National Map US Topo



MARION QUADRANGLE IDAHO - CASSIA COUNTY 7.5-MINUTE SERIES





Produced by the United States Geological Survey North American Datum of 1983 (NAD83) World Geodetic System of 1984 (WGS84). Projection and 1 000-meter grid:Universal Transverse Mercator, Zone 11T\12T This map is not a legal document. Boundaries may be generalized for this map scale. Private lands within government reservations may not be shown. Obtain permission before entering private lands.

.....NAIP, June 2017 - January 2018 Imagery.... Roads.....

 Imagery
 NAIP, June 2017 - January 2018

 Roads
 U.S. Census
 Bureau, 2016

 Roads within US Forest Service Lands
 FSTopo Data

 with limited Forest Service updates, 2013 - 2017

 Names
 GNIS, 1979 - 2019

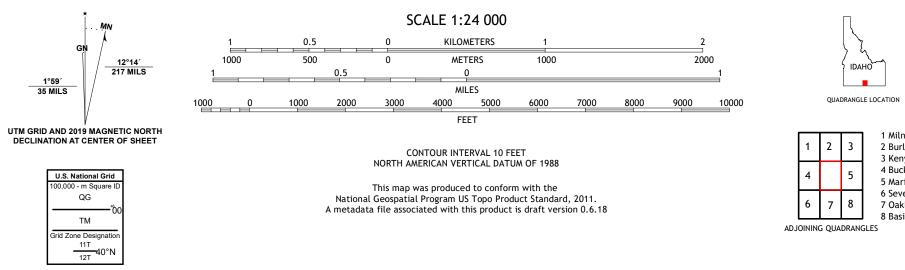
 Hydrography
 National Hydrography Dataset, 2002 - 2020

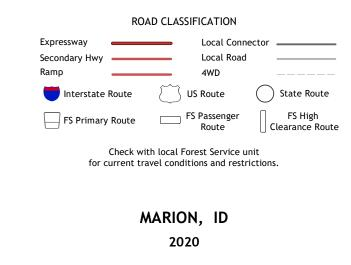
 Contours
 National Elevation Dataset, 1999 - 2002

 Boundaries
 Multiple sources; see metadata file 2017 - 2018

 Public Land Survey System
 BLM, 2019

 Wetlands
 Inventory Not Available





1 Milner Butte

2 Burley Butte

3 Kenyon 4 Buckhorn Canyon

5 Marion SE

8 Basin

6 Severe Spring 7 Oakley

NSN. 7 6 4 3 0 1 6 3 6 4 2 3 1 NGA REF NO. US GSX24 K 2 7 2 0