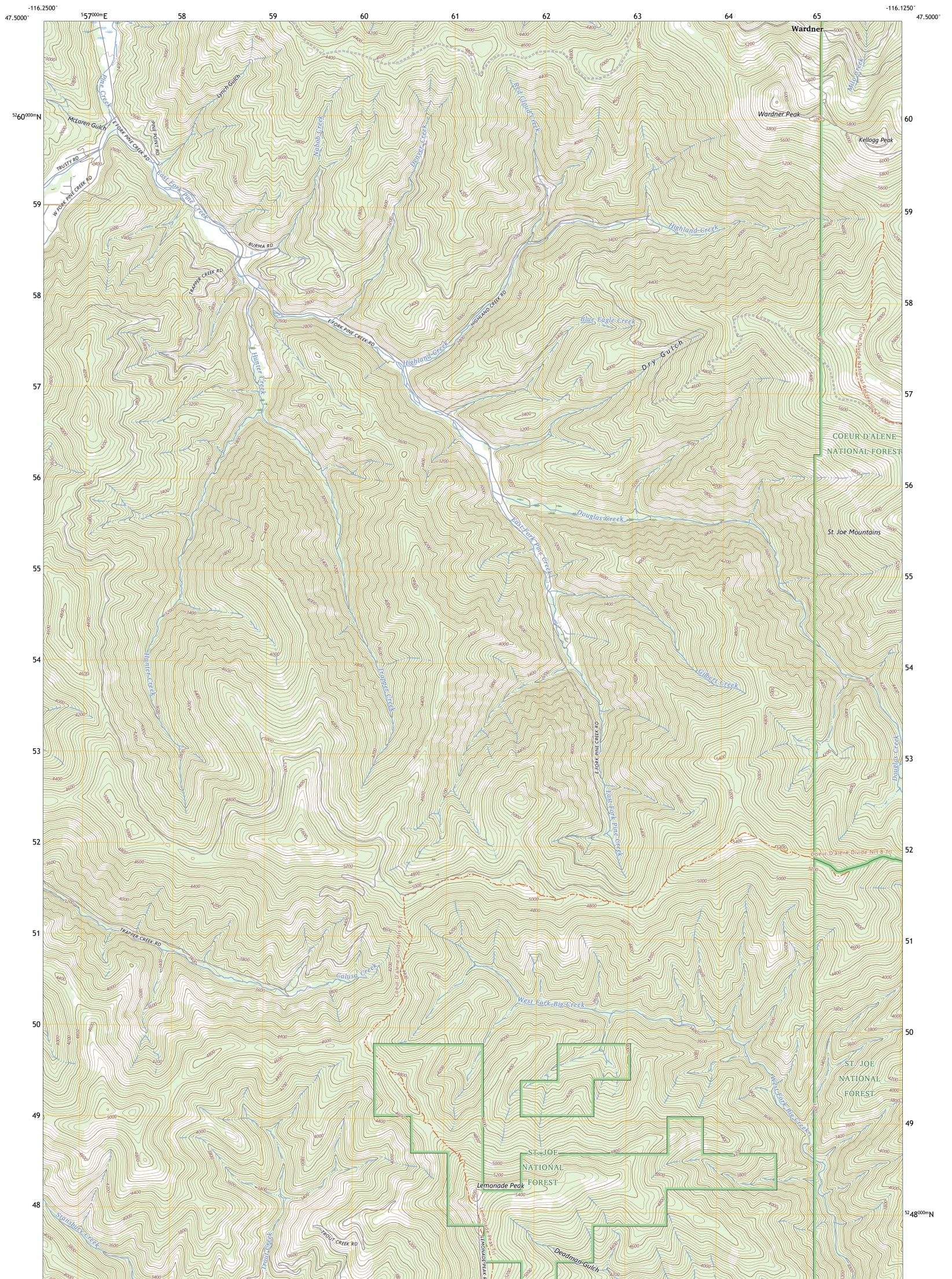


The National Map US Topo

ULST SPACE

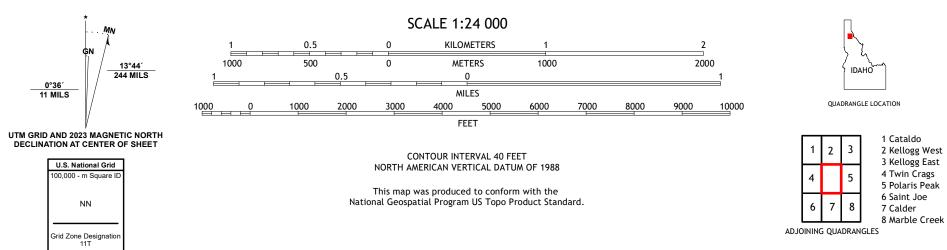
MASONIA QUADRANGLE IDAHO - SHOSHONE COUNTY 7.5-MINUTE SERIES

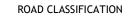




Produced by the United States Geological Survey North American Datum of 1983 (NAD83) World Geodetic System of 1984 (WGS84). Projection and 1 000-meter grid:Universal Transverse Mercator, Zone 11T This map is not a legal document. Boundaries may be generalized for this map scale. Private lands within government reservations may not be shown. Obtain permission before entering private lands.

Imagery......NAIP, August 2019 - August 2019 Roads.....U.S. Census Bureau, 2016 - 2016 Roads within US Forest Service Lands.......FSTopo Data with limited Forest Service updates, 2013 Names.......GNIS, 1979 - 2023 Hydrography.....National Hydrography Dataset, 2000 - 2019 Contours.....Multiple sources; see metadata file 2017 - 2022 Public Land Survey System......BLM, 2019 Wetlands.....FWS National Wetlands Inventory 1981







Check with local Forest Service unit for current travel conditions and restrictions.



2024

1 Cataldo 2 Kellogg West

3 Kellogg East 4 Twin Crags 5 Polaris Peak