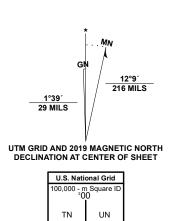
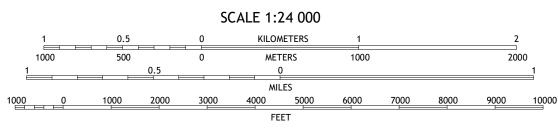


42.7500°

-113.5000°



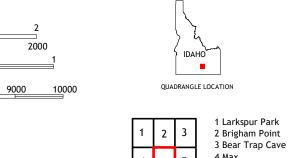
Grid Zone Designation



CONTOUR INTERVAL 20 FEET NORTH AMERICAN VERTICAL DATUM OF 1988

This map was produced to conform with the National Geospatial Program US Topo Product Standard, 2011. A metadata file associated with this product is draft version 0.6.18

TN 00 UN



ADJOINING QUADRANGLES

5 Schodde Well

7 Lake Walcott West 8 Lake Walcott East

6 Acequia



 $^{3}05^{000m}E$

42.7500° -113.3750°